
### **MAYOR OF LONDON**

# The Mayor of London's School Air Quality Audit Programme

Wessex Gardens Primary School, London Borough of Barnet



MAY 2018



## Mayor's Foreword

Poor air quality is a major public health issue and cause of inequality in our city. It is shocking that in London alone, air pollution contributes to thousands of early deaths every year, and has been linked to strokes, heart attacks, asthma, dementia and smaller lungs in our children.

We cannot allow this to continue. That is why, since becoming Mayor, I have made tackling poor air quality a priority. That is also why my administration has nearly doubled spending on cleaning up London's toxic air and we are delivering the boldest and most ambitious plan to tackle air quality anywhere in the world.

This includes introducing a new charge on the oldest, most polluting vehicles coming into central London, consulting on expanding the Ultra Low Emission Zone, making buses in London cleaner and greener, and reducing exposure to air pollution around schools.

As part of this, we launched the Mayor's School Air Quality Audit Programme in January 2017, with the aim of reducing emissions and primary school children's exposure to polluted air. I am delighted that this programme has now been completed, with 50 audits undertaken at primary schools located in the most polluted areas of London.

We are confident that implementing the recommendations from these audits will go a long way to delivering cleaner air, reducing health inequalities and, most importantly, improving the health and wellbeing of our children.

But we want to go even further. The implementation of the recommendations and dissemination of this programme offers us an invaluable opportunity to really make a difference. So, I want to see the London boroughs rolling it out to every school located in pollution hot spots.

The audit recommendations for the 50 schools that have already gone through the process are bespoke to each school, and whilst some recommendations will require funding to implement, there will be some that will not; such as changing walking routes to less exposed routes. Each report also contains a tool kit and template that could be used locally by other schools and similar organisations to undertake their own air quality audit.

We understand that schools and boroughs are under enormous financial pressure, which is why I am encouraging boroughs to prioritise funding through their Local Implementation Plan budgets provided by Transport for London (TfL). I am also urging Clinical Commissioning Groups and local businesses to consider setting aside some funding to support the funding of these recommendations.

In addition, we are keen to encourage schools to sign up to TfL's STARS (Sustainable Travel: Active, Responsible, Safe) programme, if they have not already done so. By swapping car journeys for active travel, through STARS, schools can make a real difference to our city and help create healthier streets for Londoners.

Finally, I would like to commend all those involved in the successful delivery of the School Air Quality Audit Programme - the schools, boroughs, consultants and, above all, the school children.

Sadiq Khan

Mayor of London

#### THE MAYOR OF LONDON'S SCHOOL AIR QUALITY AUDIT

Wessex Gardens Primary School, London Borough of Barnet



#### **ACKNOWLEDGEMENTS & CONTRIBUTIONS**

Wessex Gardens Primary School - Antonia Alexandrou, School Travel Plan Champion

**London Borough of Barnet** – Connie Kaphouris, School Travel Advisor, Lucy Robson, Team Leader Scientific Services, Paul Bowker, Transport Manager

#### MEMBERS OF THE PROGRAMME STEERING GROUP

Annette Figueiredo- Programme Lead, Principal Policy & Programme Officer, Greater London Authority Bruce McVean - Principal Strategy Planner – Walking, Transport for London Oli Turk – Schools and Young People Project Manager, Transport for London Paula Martin- Air Quality Analyst, Transport for London Kate Findlay, City Planner, Transport for London Susan Crisp - Schools Places Strategy Delivery Manager, Greater London Authority Liz Prosser - Senior Project Officer - Healthy Schools London, Greater London Authority Rebecca Roper - Policy & Programme Officer, Greater London Authority Ben Connor - Senior Policy & Programmes Officer, Greater London Authority Sarah Morris- Graduate Intern, Transport for London Robert Sambrooks, Customer Marketing & Behaviour Change Executive, Transport for London

#### **DISCLAIMER**

The contents of this report and its recommendations are principally based on the findings of the independent audit as of the date it was undertaken, and may not account for subsequent changes in local policy, conditions and/or circumstances in and/or around the school.

#### **Supplier**



Glenn Higgs, Associate Director, Project Director, WSP Matt Croucher, Sustainable Transport, Project Manager, WSP Justin Lingard, Air Quality, WSP Paddy Pope, Sustainable Places & Energy, WSP Martin Battle, Associate, Auditor, WSP

#### **COPYRIGHT**

## **Greater London Authority May 2018**

Published by
Greater London Authority
City Hall
The Queen's Walk
More London
London SE1 2AA
www.london.gov.uk
enquiries 020 7983 4000
minicom 020 7983 4458
ISBN
Photographs ©

Copies of this report are available from www.london.gov.uk

## **CONTENTS**

1	INTRODUCTION	1
1.1	BACKGROUND	1
1.2	OBJECTIVES	4
2	AUDIT APPROACH	9
2.1	OVERALL AUDIT APPROACH	9
2.2	AUDIT SCHEDULE – WESSEX GARDENS PRIMARY SCHOOL	11
3	CONTEXT AND INITIATIVES	15
3.1	SCHOOL CONTEXT	15
3.2	PLANNED SCHEMES & RECENT INITIATIVES	19
4	AUDIT FINDINGS: SOURCES OF EMISSIONS & EXPOSURE	25
4.1	INTRODUCTION	25
4.2	AIR QUALITY IN THE SURROUNDING AREA	25
4.3	HIGHWAYS – KEY OBSERVATIONS	28
4.4	SCHOOL GROUNDS / BUILDING - KEY OBSERVATIONS	31
4.5	KEY OBSERVATIONS – SUMMARY OF ISSUES	33
5	RECOMMENDATIONS	37
5.1	DEVELOPING THE RECOMMENDATIONS	37
5.2	KEY RECOMMENDATIONS	44
5.3	PRIORITISED MEASURES FOR THE SCHOOL	45
5.4	STARS ACCREDITATION SCHEME FOR SCHOOLS	46
5.5	HEALTHY STREETS LONDON	47
5.6	AIR QUALITY ALERTS	48
5.7	ENGAGEMENT	48
5.8	FUNDING OPPORTUNITIES	50
5.9	MONITORING	55

NEXT STEPS		59		
TABLES				
Table 1 – Audit Details		1		
Table 2 - Recommended measures for	consideration	3		
Table 3 - STARS Scheme Accreditation	n Requirements	4		
FIGURES				
Figure 1 – Overview of Approach				
Figure 2 – Key elements of the Audit		1		
Figure 3 – Outer Context Plan		1		
Figure 4 – Inner Context Plans		1		
Figure 5 – Localised Air Quality modell	ing around Wessex Gardens Primary School	2		
Figure 6 – Road Transport NO <sub>x</sub> Emissi	ons and Volumes	2		
Figure 7 – Air Pollution in the surround	ing areas	2		
Figure 8 – Summary Issue Map		3		
Figure 9 - Summary Recommendation	s Мар	4		
Figure 10 – Summary of funding oppor	tunities	5		

Appendix A – The Mayor's commitment to improving air quality: Key Documents

Appendix B - Audit template

Appendix C - Engagement material

Appendix D – Toolkit Summary

## **Chapter 1 – Introduction**

#### 1 INTRODUCTION

#### 1.1 BACKGROUND

- 1.1.1. As part of the Mayor's ambition to tackle poor air quality, WSP has been commissioned to identify a combination of hard-hitting measures and quick-win solutions to help protect pupils' health from toxic air quality, and examine new ways to lower emissions and exposure to pollution in and around primary schools.
- 1.1.2. The Mayor has stated that London is experiencing a 'public health crisis', and that he is committed to improving air quality, particularly for the most vulnerable Londoners. Over 400 primary schools are located in areas which exceed legal pollution limits, and 25% of primary schools are in areas with dangerously high levels of air pollution.
- 1.1.3. Primary school children are amongst the most vulnerable of the at risk groups, as their lungs are still developing, and toxic air can stunt their growth, causing significant health problems in later life.
- 1.1.3.1 Road transport is a major contributor to emissions, has a significant impact on air quality, accounting for around half of NO<sub>x</sub> emissions. Whilst private car use is decreasing, congestion is increasing<sup>1</sup>. Without significant intervention, as the Capital grows rapidly these trends are set to continue.



1.1.4. In response the Mayor is implementing a significant programme of measures, including bold proposals to reduce London's deadly air pollution and protect the health and wellbeing of all Londoners, including:

<sup>&</sup>lt;sup>1</sup> London Assembly, London stalling: Reducing traffic congestion in London, January 2017, Transport for London, Travel in London - Report 9 data, 2017

- The Toxicity Charge (T-Charge) now applies to older, more polluting vehicles in central London, which means that including the Congestion Charge drivers with these vehicles will now pay £21.50 total during peak congestion.
- Cleaning up London's Buses The Mayor is spending more than £300 million to transform London's bus fleet by retrofitting thousands of buses and committing to phase out pure diesel double deck buses from 2018. 12 Low Emission Bus Zones have been announced, two of which have already been delivered, putting the greenest buses on the capital's most polluted routes. The zones are expected to reduce NO<sub>x</sub> emissions by 84 per cent and thousands of school children in these areas will benefit from cleaner air.
- The Ultra Low Emission Zone (ULEZ) will supersede the T-Charge, and operate 24 hours a day, 7 days a week within the same area as the current Congestion Charging Zone (CCZ), The world's first Ultra Low Emission Zone (ULEZ) is to start 8 April 2019, approximately 17 months earlier than planned, and create stricter emissions standards for diesel vehicles, 24 hours, 7 days a week. Those that do not comply will face a charge. This is expected to reduce harmful NO<sub>x</sub> (Nitrogen Oxides) emissions by about 50 per cent in central London, 40 per cent in inner London and 30 per cent in outer London.
- Expanding the ULEZ and tightening the Low Emission Zone (LEZ) As part of the Mayor's pledge to help improve air quality and health for all Londoners, he is also proposing to make the London-wide Low Emission Zone (LEZ) stronger, and expand the Ultra Low Emission Zone (ULEZ) requirements for vehicles. This involves introducing a Euro 6 emissions standard London-wide for heavy duty vehicles (i.e. buses, coaches, Heavy Goods Vehicles (HGVs) vehicles) from 26 October 2020, and expanding the ULEZ for light duty vehicles (i.e. cars, vans and motorcycles) so that all vehicles are subject to emissions standards within an area roughly bounded by the North and South Circular Roads from 25 October 2021. The introduction and expansion of the ULEZ, and tightening of the LEZ standards, is forecast to result in a significant reduction in NOx emissions across London.
- London's taxis New taxis licensed after 1 January 2018 will need to be zero emission capable to help clean up London's dirty air, with new 'zero emission' ranks for drivers who pioneer green technology alongside a network of rapid electric charge points.
- Low emission neighbourhoods five low emission neighbourhoods have been founded across London to pioneer bold new measures to promote the use of low emission vehicles and improve local air quality, including low emission vehicle only streets, measures to promote deliveries by cycle cargo bikes and low emission vehicles, and bold proposals to promote walking and cycling.
- The London Environment Strategy is a bold and ambitious strategy, with a particular focus on air quality. The strategy was consulted on in 2017 and will be published in 2018, and seeks to address the most urgent environmental challenges facing our London, to safeguard its environment over the longer term. This will be the first strategy to bring together approaches to every aspect of London's environment, including: air quality, green infrastructure, climate change mitigation and energy, waste, adapting to climate change and ambient noise. To make the

- The Draft London Plan published in November 2017, places a considerable emphasis on air quality, with policy S|1 stating that London's air quality should be significantly improved, and exposure to poor air quality, especially for vulnerable people, should be reduced. The aim of this policy is to ensure that new developments are designed and built, as far as is possible, to improve local air quality and reduce the extent to which the public are exposed to poor air quality. This means that new developments, as a minimum, must not cause new exceedances of legal air quality standards, or delay the date at which compliance will be achieved in areas that are currently in exceedance of legal limits. Where legal limits are already met, or are predicted to be met at the time of completion, new developments must endeavour to maintain the best ambient air quality compatible with sustainable development principles. The draft London plan also highlights the importance of creating new, accessible green open space, particularly in areas where this access is lacking. The Mayor is providing funding through his Greener City Fund to create and improve green spaces and to plant trees, including in schools. A proposed new Urban Greening Factor seeks to encourage major new developments to contribute to the greening of London by incorporating measures such as green roofs, tree planting and green walls.
- Healthy Streets Approach the Mayor is embedding the 'Healthy Streets' approach in transport strategy. This promotes a holistic approach that can fulfill multiple objectives such as improving the health, liveability, social cohesion and economic prosperity of an area.
- The Mayor's Transport Strategy 2018 The Mayor has set out ambitious plans to improve transport in London over the next 25 years in his draft Transport Strategy, which will act as the backbone of transport planning across London, helping to deliver The Mayor's ambition for 80% of trips in London to be made on foot, by cycle or using public transport by 2041. It includes record investment in new and improved rail, tube and bus services, an unprecedented focus on walking and cycling, and a commitment to make the entire transport system zero-emission by 2050.
- 1.1.5. These measures in combination will dramatically improve London's air quality. However, the Mayor also wanted to take early action at 50 primary schools located in areas with some of the highest air pollution levels, so has provided £250k funding to commission The Mayor of London's School Air Quality Audits programme, to identify *hard-hitting measures* to minimise the impacts of toxic air on primary school children in some of the worse affected areas across London. This is both in terms of *reducing the sources* of harmful emissions, as well as *reducing the exposure* to these emissions. The aim is to establish a robust process and toolkit of measures, which the London boroughs and primary schools can roll out, so that every school that is located in an area of high pollution can benefit from this approach.

#### 1.2 OBJECTIVES

1.2.1. The key objectives of the Mayor of London's School Air Quality Audit Programme is to:

- Identify the sources of outdoor air quality and potential exposure by primary school children at the school and their surrounding catchment areas, and potential indoor exposure through the internal audits.
- Identify, evaluate and recommend a combination of hard hitting measures and pragmatic approaches, both within and around the school that will help a borough to reduce emissions or reduce primary school children's exposure to poor air quality at those sites, which could be delivered as part of the boroughs' Local Implementation Plan (LIP) funding schemes, as well as other sources of funding such Clinical Commissioning Groups, local businesses and charitable trusts.
- Engage school communities to educate stakeholders about the impacts of air pollution and contribute towards activities, initiatives and policies that the primary school community could implement.
- Engage eligible London boroughs and other relevant stakeholders to inform the feasibility of the proposed recommendations.
- Provide recommendations for the boroughs' consideration and future implementation, and wider dissemination.

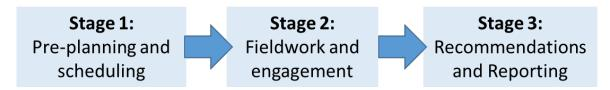
## **Chapter 2 – Audit Approach**

#### 2 AUDIT APPROACH

#### 2.1 OVERALL AUDIT APPROACH

2.1.1. The Mayor of London's School Air Quality Audits follow a structured approach, summarised in **Figure 1**.

Figure 1 – Overview of Approach



- 2.1.2. Each audits consists of broadly three key stages:
  - Stage 1: Pre-planning and scheduling
  - Stage 2: Fieldwork and engagement
  - Stage 3: Recommendations and Reporting

#### Pre-planning and scheduling

- 2.1.3. The borough air quality primary contacts were contacted by the lead Auditor, and mutually available potential dates for the audit were agreed. The borough then introduced the auditor to the school, and a schedule for the tasks to be undertaken was agreed to fit in with the operations of the school and availability of key staff contributing to the audit.
- 2.1.4. Prior to the audit air quality modelling was undertaken for the area around the school, with an assessment of the contribution to emissions made by each vehicle type on the roads around the school.
- 2.1.5. A desktop review of the local areas around the school site, and the wider catchment was also undertaken, to highlight key features for the auditor to assess further on site. This includes sources of pollution, causes of exposure, and notable features in the local area which may have a bearing on the potential mitigation measures (i.e. bus routes, pedestrian crossing locations, nearby construction sites, physical barriers such as railways or rivers). The school's STARS2 travel plan progress was also reviewed for reference ahead of the audits. Engagement materials were developed for use in delivering bespoke awareness raising interactive presentations to the children. A toolkit of measures for addressing air quality issues was developed for use in informing our recommendations for each school.

#### Fieldwork and engagement

2.1.6. The approach taken in carrying out the audit comprised of several elements, including a visit to the school by the WSP auditor and officers at the borough who deal with air quality, transport planning

<sup>&</sup>lt;sup>2</sup> STARS is TfL's accreditation scheme for London schools and nurseries, promoting travel to school sustainably, actively, responsibly and safely by championing walking, scooting and cycling.

and school travel. A key element of the audits was to capture the views of school staff, wider school community and relevant borough officers, in understanding operational considerations, behavioural traits and recent history of the school. As such, we proposed a three-fold approach summarised below:

Figure 2 – Key elements of the Audit

#### PART 1

Site walk with borough officers and a member of school staff, during peak arrival / departure times

#### PART 2

Brainstorming workshop at the school with key staff from the school, recapping the issues and discussing potential solutions.

#### PART 3

Interactive classroom emissions awareness raising talk at the school.

- 2.1.7. Initial observations and site familiarisation were undertaken by the auditor prior to the school opening. This allowed us to sense check the context maps compiled initially from desktop assessments. Observations with the borough officers and school staff were then undertaken throughout the period of drop-off and waiting activity, prior to the school gates opening, until parents have dispersed. During this critical period the auditors captured as much information as possible on activity in and around the school, with comprehensive photo records and discussions with the school staff to capture issues which often occur but were not evident during our observations. The external observations were then followed by a walk around the school building and grounds to enable the auditor to familiarise themselves with its layout, and the proximity of classrooms, nurseries, playgrounds etc to areas of poor air quality.
- 2.1.8. A brainstorming session was then undertaken, with key staff from the school and the borough officers in attendance. This session served several functions. It enabled the auditor to capture additional information on other issues and concerns not observed directly, and additional information on issues such as whether there are any plans for extensions or additional pupil intake for example. Whilst from the borough officers we were able to establish what planned or committed development is nearby, proposed or previously considered transport schemes etc. We then discussed a range of potential measures to address the issues discussed and collected feedback and suggestions from the borough and school representatives to inform the recommended measures.
- 2.1.9. An audit of the building was then undertaken with the assistance of the facilities manager, including a review of the school's boilers, their flues, the ventilation systems and kitchen extraction.

#### 2.2 AUDIT SCHEDULE – WESSEX GARDENS PRIMARY SCHOOL

2.2.1. **Table 1** provides further detail of the audit schedule and key participants from the school and borough.

Table 1 - Audit Details

Date of Audit	Thursday 7th December 2017			
School Representatives	Antonia Alexandrou, School Travel Plan Champion			
Borough Representatives	Connie Kaphouris – School Travel Advisor Lucy Robson – Team Leader Scientific Services Paul Bowker – Transport Manager			
WSP Auditors	Martin Battle			
	Timings	Description		
	0800 – 0900hrs	Initial observations and site familiarisation		
Itinerary	0915 - 1030hrs	Brainstorming Workshop		
	1030 -1100hrs	Internal site walk to appreciate the layout of the building / playgrounds School Building audit		

#### **Recommendations and Reporting**

2.2.2. The auditor reviewed the findings of the audit and preparatory assessments, with the specialist support of WSP's air quality, transport planning and buildings specialists, to develop advice and recommendations, based on a toolkit of best practice measures and case study examples.

## **Chapter 3 – Context and Initiatives**

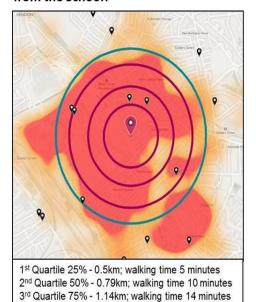
#### 3 CONTEXT AND INITIATIVES

#### 3.1 SCHOOL CONTEXT

Borough: Barnet Address: Wessex Gardens, NW11 9RR Pupil Numbers: 502 Approximately Mixed Community 48% How do pupils currently travel to / from School? 20% Walking 19% Other 12% Car 1% **Public Transport** Cycle How do staff currently travel to / from the School? 19% of staff

stated that

What is the catchment area for the school and how long would it take for pupils to walk to / from the School?



Mean - 1.39km; walking time 17 minutes

19% said they walk to / from school.

27% said they drive.

35% of staff said they use public transport.

The map to the left confirms that half of the pupils can travel to / from school within a 10 minute walk, and 75% within a 14 minute walk. The average walking time for pupils is 17 minutes.

- 3.1.1. The main entrance is on Wessex Gardens, a street which connects to the A41 Hendon Way which is a very busy urban motorway.
- 3.1.2. Approximately 33,100 vehicles per day travel on the core roads within a 200m radius of the school. This is within the upper quartile in terms of traffic volumes amongst the 50 schools assessed as part of the programme.
- 3.1.3. The desktop review and subsequent discussions with the school confirmed that 48% of pupils currently travel to / from school on foot, 20% by other modes which include Scooting (2%), Park and Stride (13%) and Car Share (5%), 19% via car and 12% by public transport.
- 3.1.4. The travelling to / from the school via sustainable means also applies to school staff, with 35% of staff members travelling via public transport and 19% on foot, indicating that they live within relatively close proximity of the school.
- 3.1.5. The school has relatively high numbers of children arriving on foot and public transport and this has been increasing over recent years. Arrivals and collections by car (19%) is relatively high but has fallen from a high of 43%. The A41 Hendon Way severs the catchment area and has limited pedestrian crossing points. It is felt that this discourages more walking to school and is a reason the proportion of remaining car mode share is relatively high. Also, the school is an area of predominately pre-war low density housing which makes the catchment area larger than what would be expected for an inner city school.
- 3.1.6. The subsequent two pages illustrates the inner and outer context plans for the school that provides detail on the main access (both pedestrian and vehicular) to the school, the location of the playgrounds where children are most exposed to air pollution, as well as bus routes in the near vicinity of the school and the catchment area for the school.

210 (5/hr each way) Key 83 (6/hr each way) 183 (6/hr each way) 210 (5/hr each way) Wessex Gardens Brent Cross Primary School Shopping Centre 240 (4/hr each way) Woodville Road Bus Stop Bus Route 113 (7/hr each way) 40 Supermarket Train Station Maple Drive Underground Station Whitefield School Wessex Cardens Local Centre Green Space Petrol Station 102 (5/hr each way) Subway or crossing Key Pedestrian routes Nayside to school 102 (5/hr each way) 226 (4/hr each way) Pedestrian Access Grampen Gardens (30) Rail Clitterhouse Park 20 Speed Limit

Figure 3 – Outer Context Plan

Figure 4 – Inner Context Plans



## 3.2 PLANNED SCHEMES & RECENT INITIATIVES LOCAL SCHEMES

- 3.2.1. The Borough has been very proactive in working with schools in the area of sustainable travel and its link to improving air quality. The current five year air quality action plan covers six broad areas. Three of these relate to schools and travel to schools; these being increasing awareness to encourage behavioural change to lower emissions and reduce exposure. Implementing localised solutions to improve the environment and incentivising the take up of cleaner transport.
- 3.2.2. During the previous air quality action plan period the Borough worked with 45 schools delivering lessons regarding air quality via an air quality apprentice. Anti-idling campaigns were held at 10 schools. An ivy screen was installed at St Joseph's Primary School, Hendon which sits adjacent to the A41 Hendon Way and has 65,000 vehicle movements a day. Utilising funds from the Mayor's air quality fund a youth engagement team toured and engaged with 1,600 secondary pupils via the 'Go you own way to school' roadshow. Results from the roadshow revealed a high level of commitment from pupils to change travel behaviour. Barnet worked with the neighbouring borough of Harrow in a joint-engagement scheme to train apprentices to engage with schools and residents to increase uptake of sustainable travel and awareness of air quality and 62 schools were visited over the two boroughs. Also 265 school pupils were given cycle training. Other achievements by the Borough include the creation of a pocket park, tree planting, cycle parking and electric vehicle charging point installation.
- 3.2.3. The Borough allows the schools once they have achieved a gold status for STARS to apply for a £5,000 sum which can be put towards travel plan measures such as cycle training or facilities. The sums are available on merit based first-come basis.

#### **BRENT CROSS REGENERATION**

The nearby Brent Cross Shopping Centre is in the final stages of approval of a major masterplan to double the size of the shopping centre. The shopping centre is situated on the northern side of the North Circular. The masterplan will see development on the southern side of the site the, including a Tesco supermarket and retail market and Whitefield Secondary School. The regeneration will include 7,500 new homes and thousands of new job opportunities. The masterplan area covers the two subways on Hendon Way that are used by pupils to travel to school and Woodville Road and Ridge Hill. It also covers the Clitterhouse Park which is another traffic route to the school. The masterplan should improve connectively for walking and cycling from the west of the catchment area in particular as currently the routes are vehicle dominated



Source: www.brentcrosslondon.co.uk

#### **WIDER SCHEMES**

#### **ULTRA LOW EMISSION ZONE (ULEZ)**

- 3.2.4. The ULEZ will operate 24 hours a day, 7 days a week within the same area as the current Congestion Charging Zone (CCZ), and comes into force on 8th April 2019. The introduction of the ULEZ will reduce exhaust emissions of NO<sub>2</sub> and particulate matter PM<sub>10</sub> and PM<sub>2.5</sub>. In 2019, all cars, motorcycles, vans, minibuses, buses, coaches and heavy goods vehicles (HGVs) will need to meet exhaust emission standards, or pay a daily charge. In the case of petrol cars and vans this means Euro 4, and Euro 6 for diesels. HGVs and coaches are also Euro 6.
- 3.2.5. As part of the Mayor's pledge to help improve air quality and health for all Londoners, he is proposing to make the London-wide Low Emission Zone (LEZ) stronger and expand the Ultra Low Emission Zone (ULEZ). This involves introducing a Euro VI emissions standard London-wide for heavy duty vehicles (buses, coaches, Heavy Goods Vehicles (HGVs) and other specialist heavy vehicles) from 26 October 2020 and expanding the ULEZ for light duty vehicles (such as cars, vans and motorcycles) so that all vehicles are subject to emissions standards within an area roughly

> dicative only, additional vehicles are ons standard is for NOx and PM unle

bounded by the North and South Circular Roads from 25 October 2021.

3.2.6. The introduction and expansion of the ULEZ, and tightening of the LEZ standards, is forecast to result in a 17% reduction in NO<sub>x</sub> emissions in the London borough of Barnet by 2020.

#### SCHOOL STARS ACTIVITIES

3.2.7. STARS (Sustainable Travel: Active, Responsible, Safe), is TfL's accreditation scheme for London schools and nurseries, to inspire young Londoners to travel to school sustainably, actively, responsibly and safely by championing walking, scooting and cycling.



3.2.8. As part of the STARS scheme schools receive bespoke guidance from the borough, high quality on-line resources with over 120 activity cards, access to a London-wide community of schools, priority access to funding, accreditation and recognition.



- 3.2.9. Wessex Gardens Primary School holds a **Silver status** of the STARS programme, and has been active in undertaking range of STARS activities, with the following recorded since September 2016:
  - Travel Activity: Other cycling activity, Dr Bike, bikeability training, The Big Pedal, walk once a week, public transport for school trips, walk to school week, private coaches for school trip, bikeability training, bikers' breakfast
  - Supporting Activity: Local authority funding, communication with parents/cares, health benefits of active travel, other curriculum activity, attend a TfL borough or school travel event, the children's traffic club.

#### HEALTHY SCHOOLS LONDON ACCREDITATION

- 3.2.10. Accreditation Status: Gold Accreditation
- 3.2.11. Healthy Schools London is a programme that supports London's schools to provide an environment and culture that helps their pupils grow to be healthy happy and learn. This



programme supports schools as they work towards an award scheme (sponsored by the Mayor of London), with a network of local coordinators, and a range of resources, tools and advice provided through this website and regular workshops for schools. Tudor Primary registered with the programme in June 2017.

## **Chapter 4 – Audit Findings: Sources of Emissions and Exposure**

#### 4 AUDIT FINDINGS: SOURCES OF EMISSIONS & EXPOSURE

#### 4.1 INTRODUCTION

- 4.1.1. The audit findings are summarised in this chapter as follows:
  - Air quality data
  - Observed issues, emission sources or exposure:
    - Highways
    - School grounds and buildings

#### 4.2 AIR QUALITY IN THE SURROUNDING AREA

4.2.1. The air quality data used to assess the pollution climate immediately around each school has used a combination of modelled and measured data. Modelled baseline NO<sub>2</sub> annual mean concentrations have been taken from the 2013 London Atmospheric Emissions Inventory (LAEI) model. NO<sub>2</sub> measurements have been derived for the past ten years (2006-16) for the closest monitoring site to the school from a combination of measurements taken from the London Air Quality Network (LAQN) and Local Authority diffusion tube sites, where available.

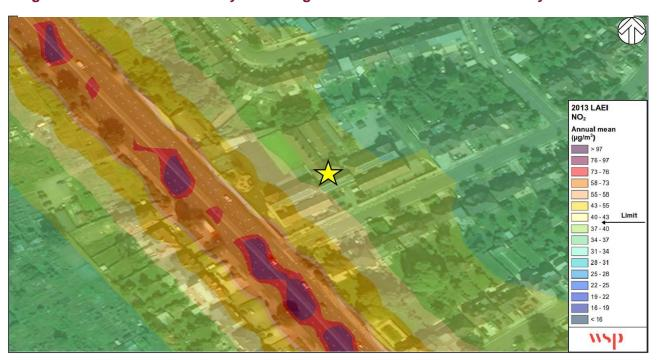


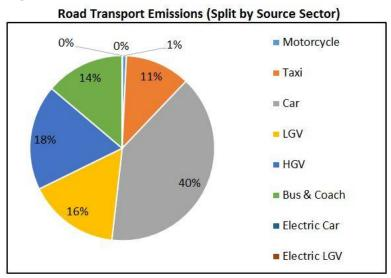
Figure 5 – Localised Air Quality modelling around Wessex Gardens Primary School

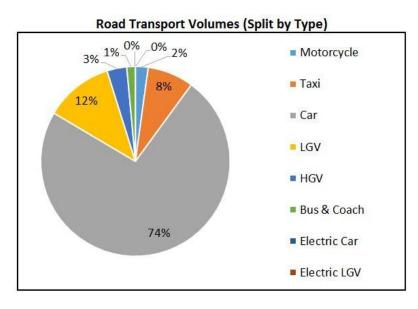
4.2.2. Briefly, the LAEI model provides mapped annual mean NO<sub>x</sub>, NO<sub>2</sub>, PM<sub>10</sub> and PM<sub>2.5</sub> concentrations on a 20m x 20m basis for the whole of London from a base-year of 2013 for 2020, 2025 and 2030. The LAEI uses air pollution emission estimates from a wide range of sources including transport, industrial, domestic and commercial combustion, agriculture and long-range transport using the

most up-to-date activity data, emission factors and projection factors. Figure 5 shows the 2013 LAEI baseline annual mean NO<sub>2</sub> concentrations within the vicinity of Wessex Gardens Primary School. The contours (changes in colours) show how the pollution gradient changes, with distance, away from the heavily trafficked A41 Hendon Way. NO<sub>2</sub> concentrations are predicted to be higher along the northern boundary of the school, which is closest to the main road.

4.2.3. Nearly 50% of NO<sub>x</sub> emissions in London are from road transport. Vehicle emissions data for the LAEI modelled road links within 200m of the school, split by source, have been analysed to identify the key sources contributing to NO<sub>2</sub> in the vicinity of the school. The pie chart below shows that that HGVs account for 3% of the total traffic but contribute 18% of the transport related NOx emissions locally. Cars are the higher contributors accounting for 40% of the NOx emissions locally.

Figure 6 – Road Transport NO<sub>x</sub> Emissions and Volumes





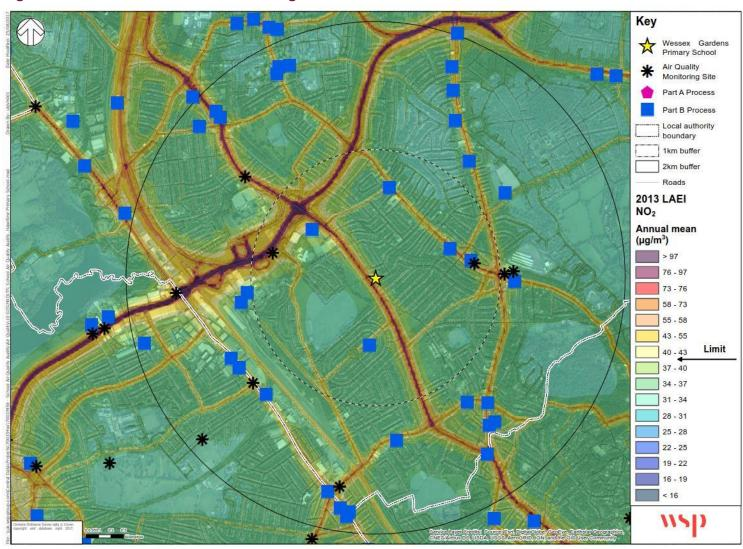


Figure 7 – Air Pollution in the surrounding areas

Note: Part A and B Processes include regulated industrial installations that have the potential to cause pollution and are required to have an Environmental Permit to operate, including facilities which carry out industrial processes, waste activities, mobile plant and solvent emission activities.

#### 4.3 HIGHWAYS – KEY OBSERVATIONS

- 4.3.1. The school has two pedestrian entrances for pupils and a separate gated entrance to the staff car park. All entrances are on Wessex Gardens. The first and principal entrance as it leads the school office is situated 20 metres way from A41 Hendon Way, and the second is situated 65 metres away from the A41. The vehicle entrance for the staff car park is positioned between the two.
- 4.3.2. Wessex Gardens is wide at approximately 9 metres and is two way. It joins A41 Hendon Way as give way junction. The kerb radii at the junction and width of the road allows traffic to turn from Hendon Way into Wessex Gardens at relatively high speeds. This makes crossing Wessex Gardens particularly hazardous for pedestrians at the junction. Also, the drop kerbs are inadequate and there is no tactile paving at the crossing point.
- 4.3.3. There is a bus stop layby immediately south of Wessex Gardens junction. School pupils and parents arriving by bus tend to cross diagonally over Wessex Gardens to the school entrance. The Borough has provided a drop kerb and tactile paving a distance east on Wessex Gardens but this was not on the desire line and was not used. There is a safety concern with this issue of the diagonal crossing and the Borough and Wessex Gardens Primary School were in correspondence to resolve it.
- 4.3.4. An extensive length of school keep clear markings are provided on the north side of Wessex Gardens and this is enforced by CCTV, which is particularly affective. Drop off activity was observed on the south side of Wessex Gardens which has a single yellow line restriction, and to the north of the school keep clear markings. Owing to the width of Wessex Gardens double parking occurs, and waiting in cars with the engines idling is also common.
- 4.3.5. Parents were observed performing turning manoeuvres in their cars within Wessex Gardens to head east and avoid entering the A41 Hendon Way.
- 4.3.6. The morning arrival period was observed. The school reported that the afternoon collection time was worse for the issues such as double parking etc.
- 4.3.7. The catchment area is severed by the A41 Hendon Way which is a six lane urban motorway with 40mph speed limit enforced by a speed camera as it passes the school. Walking to the primary school from the west side of the catchment is limited by the number locations where pedestrians can cross this road. At the northern end nearest the North Circular road there is a subway by Woodville Road. To use this subway pupils are required to walk through the car park of the Tesco Supermarket or via Marble Drive which leads to an alleyway close to the subway. The school informs that a pupil was in collision with a car with fatal consequences, the Borough confirmed the location as Marble Drive. Walking from this subway to the school involves a 400 metre walk alongside the A41 Hendon Way being exposed to high levels of emissions; it is also an unpleasant experience because of noise and speed of traffic.
- 4.3.8. To the south (110 metres) there is a second subway in line with an access to Clitterhouse Park, which is opposite Ridge Hill Road. Walking through Clitterhouse Park is a traffic free route away from emissions but the footpaths in the park do not have street lighting and this deters some parents from using the route in the winter months.
- 4.3.9. The subways are not a pleasant experience but are maintained and lit. The reduced sight lines owing to corners increase the fear of crime. Also, the subways are not obvious to people who do not know the area well, and the walking routes from east to west are not way posted.

- 4.3.10. The third crossing point is further south still (326 metres) and there is a traffic signal controlled junction with A41 Hendon Way and Pennie Drive. The junction has signalled controlled pedestrian crossing in a staggered arrangement on the southern arm only. There are no controlled facilities on Pennine Drive and pedestrians are required to walk between traffic streams, which would be difficult with young children, and is potentially further deterring parents from walking to school from the west and may be driving instead.
- 4.3.11. Within the residential side streets east of the school the junction bell-mouths are wide which give the appearance of vehicle dominance and allow drivers to turn into and from these roads at higher speeds. Drop kerbs for pedestrian crossings are haphazardly provided but without tactile paving. The roads do not give appearance of safe pedestrian environment to be walking young children.

#### **Summary – Key Issues**

A41 Hendon Way severs catchment area and has limited crossing points that are poorly way posted and/or unlit. The most used pedestrian crossing on the A41 at the Brent Cross end involves a substantial walk alongside the high traffic emission of the A41. Wessex Gardens is wide encouraging higher speeds, double parking and turning manoeuvres within the road.



Wessex Gardens pedestrian crossing at A41



Observed diagonal crossing at junction bell mouth



Bus stop south side of Wessex Garden



Parent and pupil walking alongside the A41 Hendon Way to school



Wessex Gardens viewed south showing width allowing higher speeds

#### 4.4 SCHOOL GROUNDS / BUILDING - KEY OBSERVATIONS

- 4.4.1. The school building is around 100 years old. It is predominantly single storey but has a few rooms including classrooms on the second floor. The windows have all been replaced with UPVC double glazed units that can be opened to naturally ventilate the building as required. The building has air vents at roof level to the rooms below to provide constant ventilation and these are original to the building.
- 4.4.2. The school has plans to expand further into the loft space to provide more accommodation. The school also has its own swimming pool housed in a separate building to the north of the site and adjacent to the A41 Hendon Way.
- 4.4.3. The school grounds are separated from the A41 Hendon Way by 5 metres. There is a wall and metal railing between the road and the KS2 playground with nothing else to prevent emissions or noise reaching the children.
- 4.4.4. The nearest part of the building which contains year 6 class rooms at second floor level is 12 metres from the A41 Hendon Way kerb line. The windows can be opened to ventilate the classrooms but this is rarely done owing to traffic fumes and noise level.
- 4.4.5. The uptake of cycling and scootering to school has overwhelmed the available parking spaces for the bikes and scooters. However, this is not discouraging pupils. The cycle and scooter parking is not sheltered from the elements.
- 4.4.6. The school is heated by two year old gas fired condensing boilers. The combined flues discharge in the middle of the school site at above the roof ridge height. The school is well insulated and the boilers typically only are required to run for three hours of the day to heat the school sufficiently.
- 4.4.7. The school swimming pool has an older and separate gas boiler that is coming to the end of its useable life. Its flue discharges above the roof of the swimming pool at corner of the site on Hendon Way side away from the playground.
- 4.4.8. The kitchen has two gas fired water heaters that are discharging through the wall to the outside at low level. There is also a separate gas fired boiler that discharges through the wall at low level into the KS2 playground which emissions would increase exposure to NO<sub>x</sub>
- 4.4.9. The primary school has a lot of pupils whose parent's first language is not English. This makes it difficult for engagement and raising awareness to air quality and how travel choices can affect this.
- 4.4.10. The staff car park has space for around 15 vehicles but this is not sufficient and teachers park on the road. Parking restrictions require them to move the vehicles halfway through the school day to avoid fines.

#### **Summary – Key Issues**

■ Limited screening around most exposed areas – the KS2 playground, Y6 class rooms are in most exposed areas and are reliant on natural ventilation.





Fence and elevated separation between playground and A41 Hendon Way

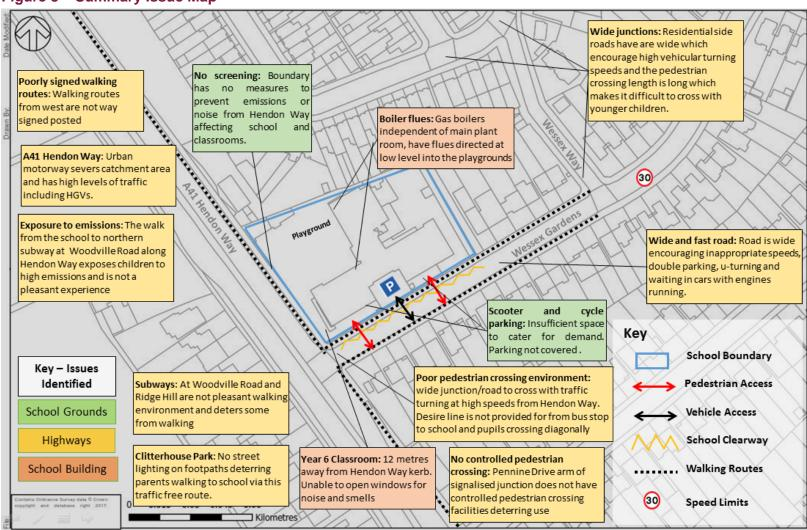
Well used pupil scooter and cycle parking



Gas boiler flue discharging at low level in KS2 playground

#### 4.5 KEY OBSERVATIONS – SUMMARY OF ISSUES

Figure 8 – Summary Issue Map



## **Chapter 5 – Recommendations**

#### 5 RECOMMENDATIONS

#### 5.1 DEVELOPING THE RECOMMENDATIONS

- 5.1.1. Based on the preceding desktop research, site audits and stakeholder feedback, a range of recommended measures and initiatives have been identified to deliver air quality improvements and reduced exposure to air pollution. The recommendations will not in themselves solve the air quality problem, but will each contribute directly or indirectly to helping improve the situation in and around the schools.
- 5.1.2. These recommendations are drawn from a comprehensive School Air Quality Audit Toolkit of Measures, researched and developed as part of the Mayor's Air Quality Audits project (see Appendix D for further details). The toolkit has been compiled from a review of best practice approaches and new technologies, including both well established and simple measures, and more innovative or harder hitting measures. The measures include both physical measures and softer behavioural measures.
- 5.1.3. The characteristics of the local area, school site and school building have then been accounted for in identifying and tailoring a suitable package of measures to address the issues identified in causing sources of pollution or exposure to air pollution. These recommendations have also sought to be cognisant of any relevant existing plans for the local and wider area around the school (see Section 3.2).
- 5.1.4. A key facet of this approach, and the palette of measures from which measures were identified, is that they represent a holistic approach, as promoted by the Healthy Streets approach, in seeking to address a broad range of factors which each influence how streets are used, how people travel and consequently how clean the air is in and around the school. As such whilst a number of measures are less directly related to air quality, they were felt to offer the potential for contribute indirectly, for example through creating a better and safer environment for travelling by sustainable modes.
- 5.1.5. Table 2 on the following page sets out the list of recommendations. For the purposes of this assessment they have been categorised as proposals associated with either Highways, school grounds or school building. In order to enable comparison of each measure, and to assist the school, borough and other stakeholders, in determining which measures to prioritise, each has been assessed against a series of key criteria:

#### Potential Air Quality Improvement

- Low nominal measureable change but a tangible reduction in sources or exposure
- Medium a small measurable change in air quality
- High a large measureable improvement in air quality

#### Wider Benefits

 Such as improved safety, visual amenity, child health and welfare, improve learning environments, costs savings, promotion of sustainable transport, contributes to STARS or Healthy Schools London.

- Cost (Note these reflect the overall costs, but these may vary amongst difference stakeholders).
  - Low <£10k</li>
  - Medium £10k-100k
  - High >100k

#### Deliverability

- Quick Win readily deliverable within 12 months
- Medium term deliverable within 1-3 years
- Longer term only deliverable in the longer term (i.e. over 3 years)

#### Stakeholder Support

- Low likely to be significant objections which could delay/prevent the scheme
- Medium may be some objections and will require consultation but not significant delays
- High likely to have strong support from key stakeholders
- 5.1.6. These are high level comparative analyses intended to offer a means of considering the recommendations against one another in relative terms. Further more detailed research and options development would be required to quantify these recommendations in greater detail, such as would be undertaken in a subsequent feasibility study. The implementation of the measures will be dependent on securing funding to enable delivery over time (see section 5.8), as well as undertaking feasibility assessments and scheme prioritisation.

Table 2 - Recommended measures for consideration

		ded measures for consideration			ential Air Improven				Cost		De	liverabili	ty	Expected Stakeholder Sup		
	Measure	Description	Purpose	Low	Medium	High	Wider Benefits	Low	Medium	High	Quick Win	Medium Term	Long Term	Low	Medium	High
Hig	<b>hway</b> (Key Stak	reholder: Borough)			_	<u>'</u>							'			
1	Anti-Idling	Signage at the front of the school, banner and awareness raising to launch, and enforcement.	Reduce sources	х			<ul><li>Supports STARS and HSL objectives</li></ul>	х			х					X
2	Road improvement s	Create 'school street' by closing Wessex Gardens from the A41 Hendon Way to Wessex Way for a 30 minute period during the arrival and pick up time to reduce chance of conflict with vehicles turning, and to reduce the level of emissions and exposure. Access restricted to permit holders only, who may include residents, blue badge holders and school staff.	Reduce sources and exposure	x			<ul><li>Road safety</li></ul>	x				X			Х	
3	Road improvement s	Provide street lighting on the traffic free walking routes through Clitterhouse Park to encourage walking on emission free routes	Reduce exposure: promote walking, scooting and cycling by providing improved local conditions	х			<ul><li>Road safety</li></ul>		х			X		х		
4	Road improvement s	Provide wayfinding signage particularly from the west of catchment area, via traffic free routes, to ensure parents and pupils appreciate that walking to school is an option	Promote walking, scooting and cycling by providing improved local conditions	х			<ul><li>Road safety</li></ul>	х			х			х		
5	Road improvement s	Improve the residential side street junctions of A41 Hendon Way/ Wessex Gardens, Wessex Gardens/Wessex Way, Wessex Way/Woodstock Avenue and junctions on Hamilton Road, and expand over the residential area to Brent Cross Station and Golders Green Road. With the objective of slowing turning vehicles and shortening and formalising pedestrian crossings to encourage walking to school.	Promote walking, scooting and cycling by providing improved local conditions	x			<ul><li>Road safety</li></ul>		x			x		х		
6	Road improvement s	Narrow Wessex Gardens by building out footway adjacent to the school. This will reduce pedestrian crossing length. Prevent double parking. Prevent U-turning in road.	Promote walking, scooting and cycling by				<ul><li>Road safety</li></ul>		х			х			X	

	Measure				ential Air Improven				Cost		De	liverabilit	ty		Expected holder Su	
	Measure	Description	Purpose	Low	Medium	High	Wider Benefits	Low	Medium	нgін	Quick	Medium Term	Long Term	Low	Medium	High
		Encourage lower vehicular speeds. The additional footway space gained can be used for tree planting and/or greening to capture emissions.	providing improved local conditions													
7	Engagement & Behaviour Change	Promote the Mayor of London's Healthy Streets approach which aims to improve air quality, reduce congestion and make London's diverse neighbourhoods greener, healthier and more attractive places to live, work, play and do business. Take a proactive role in endorsing the approach and supporting these initiatives.	Reduce sources and exposure			x	<ul> <li>Promotion of sustainable travel</li> </ul>			х			x		х	
High	Highway (Key Stakeholder: TfL)															
8	Pedestrian facilities	Deep clean and maintain subways, stairs and ramps. Provided mirrors to improve sightlines and reduce fear of crime to encourage walking to school	Promote walking, scooting and cycling by providing improved local conditions	х			<ul> <li>Road safety</li> <li>Child health and welfare</li> <li>Promotion of sustainable transport</li> </ul>	Х			x			X		
9	Green infrastructure	Install planting in eastern grass verge of A41 Hendon Way to capture some emissions from traffic reducing exposure to pupils walking from northern subway to school and improve experience by providing barrier to traffic. Consider planting within central reservation.	Promote walking, scooting and cycling by providing improved local conditions	х					х			х		х		
10	Pedestrian facilities	Provide a traffic signal controlled pedestrian crossing on the Pennine Drive arm of the A41 Hendon Way junction to encourage walking	Promote walking, scooting and cycling by providing improved local conditions	х			<ul> <li>Road safety</li> <li>Child health and welfare</li> <li>Promotion of sustainable transport</li> </ul>		х			х		х		
Sch	School Grounds (Key Stakeholder: School/ Borough)															
11	Green infrastructure	Install green screening/climbers around the exposed boundary brick wall with the A41 Hendon Way and a length along Wessex Gardens. A dense vegetation layer with a high leaf density can catch some pollutant and particulates and hang on to them until they can be washed away by rainfall.	Reduce exposure to emissions and noise	х			<ul><li>Visual amenity</li></ul>		х			х				х

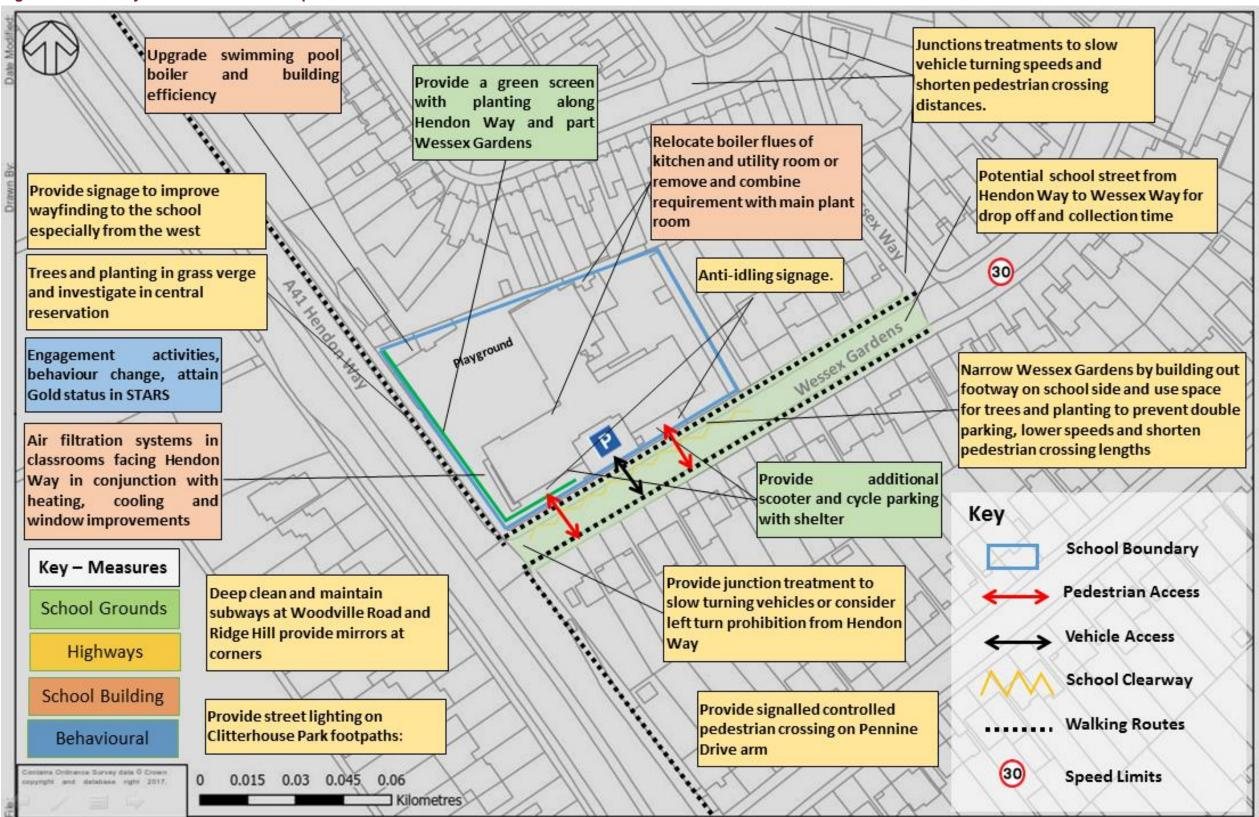
					ential Air Improvem				Cost		De	eliverabili	ty		Expected Stakeholder Support		
	Measure	Description	Purpose	Low	Medium	High	Wider Benefits	Low	Medium	High	Quick Win	Medium Term	Long Term	Low	Medium	High	
12	Scooter/ Cycling	Increase scooter and cycle parking spaces and provide shelter to the elements for pupils and staff to encourage sustainable / healthy travel behaviour, particularly near the main entrance.	Reduce sources: promote: walking, scooting and cycling by providing improved local conditions	x			<ul> <li>Promotion of sustainable transport</li> <li>Supports STARS objectives</li> </ul>	х			х					x	
Sch	ool Building (k	(ey Stakeholder: School/ Borough)															
13	Extractors/bo ilers	Relocate the flues for the kitchen water heaters and boiler discharging onto playground so that they discharge away from pupil areas and can be dispersed. Ideally remove boilers and combine heating and hot water requirement to main plant room boilers to improve overall gas efficiency.	Reduce exposure to emissions	x					х			х				х	
14	Extractors/bo ilers	Upgrade the swimming pool boiler to ensure that it is of maximum efficiency in addition to ensuring building is well insulated to maximise efficiency and reduce gas burning emissions. Consider replacing with an Ultra Low NOx gas boiler with dry NOx emissions not exceeding 40 mg/kWh (at 0% O2). Where possible replace with Heat Pumps with zero local emissions, particularly where more significant building changes are planned. As whilst there are significantly higher costs to install and require remedial works, they will reduce ongoing costs and greatly reduce emissions, increasingly so as electricity generation becomes increasingly decarbonised.	Reduce emissions	x					X			X				X	
15	Air filtration	Consider investing in air filtration systems in classrooms most exposed to poor air quality particularly the year 6 second floor classrooms adjacent to Hendon Way which are reliant on natural ventilation. These systems are relatively high cost, only cover a single room per unit, and do require ongoing maintenance and power consumption, but have demonstrated some encouraging initial scientific evidence of efficacy, with titanium dioxide proven to act as a reducer for NO <sub>x</sub> and NO <sub>2</sub> , and some claims it will eliminate	Reduce exposure to emissions	x			<ul> <li>Improved learning environments</li> <li>Child health and welfare</li> </ul>		x			X			X		

					ential Air mprovem				Cost		De	eliverabilit	ty	Expected Stakeholder Support		
	Measure	Description	Purpose	Low	Medium	High	Wider Benefits	Low	Medium	High	Quick	Medium Term	Long Term	MoJ	Medium	High
		99.5% of NO <sub>2</sub> . They can also assist with virus elimination/reduction.														
Beh	avioural Measu	res (Key Stakeholder: School/ Borough)														
16	Engagement & Behaviour Change	Deliver lesson plans with bespoke materials, poster and London school curriculum raising awareness of the issues and the type of measures that can have a positive impact on reducing poor air quality	Awareness raising and behavioural measures	x			<ul> <li>Awareness         <ul> <li>raising</li> </ul> </li> <li>Supports STARS         <ul> <li>and HSL</li> <li>objectives</li> </ul> </li> </ul>	х			х					х
17	Engagement & Behaviour Change	Prepare 'Welcome Packs' in a number of languages for new pupils / parents that includes the promotion of apps / sites such as 'www.walkit.com' to a) promote walking to / from school and b) promote the suitable walking routes to avoid air pollution hotspots.	Behavioural measures / reducing exposure to emissions.	х			<ul> <li>Awareness raising</li> <li>Secure community buyin for measures</li> </ul>	х			х				х	
18	Engagement & Behaviour Change	Attain gold status, which would entail keeping a range of measures promoting active travel and reduced emissions, also signposting additional initiatives and avenues of support. The framework also helps document and track progress, and implement recommendations.	Behavioural measures / reducing exposure to emissions.	x			<ul> <li>Supports STARS and HSL objectives</li> </ul>	х			х	X				x
Wid	er Measures (K	ey Stakeholder: Borough/ TfL/ GLA/ Central Gov	rernment)				'									
19	Targeted scrappage scheme for polluting vehicles entering London	Engage with any future proposals or consultations regarding the introduction of a targeted scrappage scheme, aimed at more polluting vehicles recorded entering London regularly over an extended period, promoting a transition to ultra-low emission vehicles, in conjunction with measures to promote more sustainable transport.	Reduce sources and exposure			х				X			X	x		
20	Reform Vehicle Excise Duty	Lobby national government to reform Vehicle Excise Duty to reflect emissions of local pollutants as well as CO <sub>2</sub> , and remove the ongoing incentivisation this lends to diesel vehicles.	Reduce sources and exposure			х			х				X	X		
21	Promote a transition to electric heating and heat pumps	Seek to promote the principles of 'an all- electric city', including reducing/eliminating the use of gas in buildings, which city wide account for over 33% of emissions, by requiring or incentivising the use of electric heating/cooling via heat pumps in new buildings and major redevelopments.	Reduce sources and exposure			х			х				X	x		

					ential Air ( Improvem			Cost			Deliverability			Expected Stakeholder Support		
Measure		Description	Purpose	Low	Medium	High	Wider Benefits	Low	Medium	High	Quick	Medium Term	Long Term	MoT	Medium	High
22	Reform Buildings Regulations to promote heat pumps	Support and promote dialogue at a national level concerning buildings regulations and how they're calculated to better account for local air quality issues as well as energy efficiency, and so promote wider deployment of technologies such as heat pumps.	Reduce sources and exposure		х				х				Х	х		
23	Zero emis- sion zones	Review the effectiveness of planned measures and develop an approach for introducing a zero emission zone in central London and town centres in the short to medium term, and larger inner London and London-wide zones in the longer term. To be developed in conjunction with other policies such as the creation of Liveable Neighbourhoods, reducing road danger and making more efficient use of the street network, including for freight and servicing. Any specific schemes would be subject to statutory consultation.	Reduce sources and exposure			X				X			X	x		

#### 5.2 KEY RECOMMENDATIONS

Figure 9 – Summary Recommendations Map



#### 5.3 PRIORITISED MEASURES FOR THE SCHOOL

5.3.1. To help prioritise what measures should be progressed for the school, borough officers and representatives of the school were asked:

'Based on the toolkit of measures and the findings of the observations and initial analysis, what are the top three measures you would prioritise for the school?'

- 5.3.2. Three of the more key measures were considered to be (in no particular order):
  - Anti-idling signage /enforcement;
  - Improving pedestrian crossings to the school; and
  - Improving awareness among the parents.
- 5.3.3. Ultimately, following an internal review of the information gathered at the audit, the report recommends the following priorities.

#### Green infrastructure

Install green screening/climbers around the exposed playground to A41 Hendon Way and part of Wessex Gardens. This could be enhanced by planting within the verge of Hendon Way and potentially the central reservation. If the footway on Wessex Garden is widened this would provide additional space for trees and planting. A dense vegetation layer with a high leaf density can catch some pollutant and particulates and hang on to them until they can be washed away by rainfall. It



may also reduce the noise of traffic in the grounds and classrooms improving the learning environment.

#### School Street – Wessex Gardens and Anti Idling Signage Campaign

Wessex Gardens can be chaotic and double parking, u-turning and through traffic can make it difficult to walk to the school and may be discouraging some from walking or cycling to the school and driving instead worsening the problem. While some of the issues can be resolved through street works, such as traffic calming, build-outs and junction treatments, or prohibition of movements such as left turn bans or making Wessex Gardens one-way. It might be more cost effective to consider a timed closure of the Wessex Gardens from Hendon Way to Wessex Way at drop off and collection time.



This would contribute towards reducing sources of emissions in a localised area as well as help create a safer, more pleasant environment for children / parents travelling to / from school.

This 'School Street' would prevent drop-off / pick-up activity by vehicle. It is envisaged that this would include signage to inform drivers of the restrictions and the implementation of cameras to enforce the restrictions. This could be undertaken as a trial before a decision is made on whether to make it permanent.

#### Removing or relocating gas burning appliances

There are a number of gas burning appliances associated with the school that have flues that are discharging at low level into areas that children spend time increasing their exposure to poor air quality, also some of these flues are near windows that can be opened, which may allow emissions to enter the building. These appliances should have the flues diverted to a higher level away from windows where emissions can be dispersed or ideally removed and the schools main plant room boilers used instead to maximise efficiency and utilise the high level flues.

Also, owing to the proximity of the schools swimming pool and boiler flue to the playground the efficiency of the boiler should be investigated to ensure that the minimum amount of gas is being burnt to reduce NO<sub>x</sub> emissions, in conjunction with reviewing the thermal efficiency of the building

#### 5.4 STARS ACCREDITATION SCHEME FOR SCHOOLS

5.4.1. STARS is TfL's world leading school travel accreditation scheme, inspiring young Londoners to travel smarter and more sustainably, and should form the framework within which the behaviour change related components of the above recommendations are recorded.



- 5.4.2. Many of the recommendations would also serve to contribute towards the required 'travel activities' and 'support activities' required to attain Gold status which should ultimately be the aim for the school.
- 5.4.3. Equally by embracing the STARS process, delivering sustainable travel activities, achieving modal shift targets and demonstrating effective community engagement, the school will have successfully delivered air quality improvements through reduced travel by cars. The framework of STARS enables the school and borough to document, track and share their continued progress, and embed and implement the recommendations throughout the school community.
- 5.4.4. Schools are encouraged to note any air quality related activity undertaken on their TfL STARS profile stars.tfl.gov.uk, and to help inspire other schools, they are required to tell their story for each activity they have delivered.
- 5.4.5. Table 3 outlines the requirements for achieving the Bronze, Silver and Gold accreditation. Wessex Gardens Primary School has achieved Silver accreditation.

**Table 3 - STARS Scheme Accreditation Requirements** 

Bronze	Silver	Gold
<ul> <li>Complete 10 different 'travel activities' from the list of 80. Evidence is not required but it is recommended.</li> </ul>	<ul> <li>Complete 20 different 'travel activities' from the list of 80. Evidence is required and must be submitted to the STARS website.</li> </ul>	<ul> <li>Complete 25 different         <ul> <li>'travel activities' from the</li> <li>list of 80. Evidence is</li> <li>required and must be</li> <li>submitted to the STARS</li> <li>website.</li> </ul> </li> </ul>

- Complete 6 different 'supporting activities' from the list of 40. Evidence is not required but it is recommended.
- Complete a hands up survey (with a respondent rate of at least 90%) to get a baseline understanding of how pupils get to school
- Set targets for a minimum of two modes
- Complete 10 different 'supporting activities' from the list of 40. Evidence is required and must be submitted to the STARS website.
- Demonstrate that a shift away from the car has been achieved through hands up survey results
- Record its staff travel patterns, through the same hands up survey method
- Set up a School Travel Plan working group with student representatives
- Present various bits of evidence of pupil, governor, staff and school council involvement (such as meeting minutes)
- Conduct consultation with parents and show results of this
- Carry out research and/or consultation

- Complete 15 different 'supporting activities' from the list of 40. Evidence is required and must be submitted to the STARS website.
- Demonstrate that mode share has been shifted away from the car by at least 6%, or that 90% of travel is done by non-car modes
- Demonstrate that the targets from the last academic year were achieved or exceeded
- Demonstrate that residents and neighbours are aware of the school's plans to promote safer and more active travel
- Demonstrate that the travel plan is an agenda item on at least one senior management meeting per year
- Demonstrate that safe and active travel is part of the School Development Plan
- 5.4.6. Our recommended measures for the school include a number of initiatives that would also count towards attaining their Gold STARS scheme accreditation, including: engagement with neighbours and businesses. STARS activity cards are available for these measures, as well as wide range of other topics <a href="https://stars.tfl.gov.uk/Explore/Idea">https://stars.tfl.gov.uk/Explore/Idea</a>.

#### 5.5 HEALTHY SCHOOLS LONDON

- 5.5.1. The Healthy Schools London programme should also as framework for promoting sustainable transport measure that will contribute towards improved local air quality. To achieve the Healthy Schools London Bronze award, one of the criteria is that "the school promotes active travel to and from school", and provides a number of examples, including:
  - By implementing a school travel plan and running active travel initiatives such as:
  - walk/cycle to school days
  - walkers/cyclers breakfast clubs
  - cycling at break times
  - pedestrian skills and cycle training
  - active travel competitions
  - accreditation programmes

- 5.5.2. The schools must complete the following statements:
  - Active Travel is promoted by:
  - School travel plan: Date awarded/reviewed
  - Active travel initiatives including:
- 5.5.3. Our recommended measures for the school include a number or initiatives that would also count towards these criteria, including a variety of proposals to promote improved environments for walking, scooting and cycling, and initiatives to promote behaviour change and raise awareness of benefits of active travel.

#### 5.6 AIR QUALITY ALERTS

- 5.6.1. When high and very high air pollution is forecast, air quality alerts are displayed at many public locations across London including 2,500 bus stop countdown signs and all Tube stations. Alerts and guidance are also available via social media, an app and a text alert service providing information and guidance on the alert level.
- 5.6.2. The Mayor has recently (January 2018) expanded his existing air quality alerts systems and appointed King's College London to continuously monitor air pollution using the existing air quality monitoring network and cutting-edge modelling tools, delivering alerts as required. They will also directly notify a wider group of stakeholders so that the alerts are disseminated more widely and targeted at Londoners who are most vulnerable to the impacts of poor air, including schools.
- 5.6.3. Each school has been provided with further information via email on what the alert means, and how to reduce pupils' personal exposure, and they can contact <a href="mailto:AirQualityLondon@london.gov.uk">AirQualityLondon@london.gov.uk</a> for more information.

#### 5.7 ENGAGEMENT

5.7.1. Engagement activities to raise awareness of the issue of air quality amongst children and the school community are fundamental to achieving change.

# MAYOR'S LONDON CURRICULUM PROGRAMME

5.7.2. The London Curriculum offers a wide range of highquality teaching resources supporting most subjects on the national curriculum, CPD for teachers and events for children. Resources and activities are



inspired by the city's diverse culture, heritage, science and technology, built environment, green spaces and rivers.

5.7.3. The Mayor of London's Air Quality Audits will be supported by a new programme of targeted activity delivered through the London Curriculum. The focus of the programme is to support teacher subject knowledge, and confidence to tackle air quality as a science subject recognising that this requires a

wide knowledge and skill base of science, statistics and mapping. Activities associated with the above is detailed in Appendix C, for delivery by the schools / London Curriculum during the spring and summer terms, and summarised below:

#### **AUTUMN TERM**

- WSP undertake school AQ audits
- London Curriculum engage with schools / school champion.
- By mid-October publish forward dates for spring term activity.
- Publish London.gov. web page which brings together the offer.

#### SPRING TERM - TEACHER FOCUSED ACTIVITY

- STEM Learning package of available cpd on air quality
- RGS primary school geography network meeting
- ESRI training on mapping software for schools
- GLA provides schools with results and recommendations from WSP's audits, including outputs to be used for lesson material to use in future projects / initiatives.
- Schools undertake project with pupils.
- National Clean Air Day June 2018.
- Support from IRIS/Science Learning Partnership/STEM Ambassador TBC.
- Schools recognition of air quality projects/celebration TBC.

# SUMMER TERM – PUPIL FOCUSED ACTIVITY HEALTHY EARLY YEARS LONDON (HEYL)

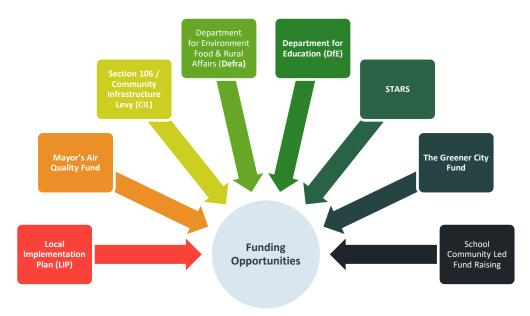
5.7.4. Building on the success of Healthy Schools London, Healthy Early Years London is an awards scheme funded by the Mayor of London that supports and recognises early years setting achievements in child health, wellbeing and school readiness. Healthy Early Years London focuses on the whole child and gives settings a framework for their activity with children, parents, carers and staff and the wider community. HEYL will help to reduce health inequalities by creating environments which support a healthy start to life and promote a whole setting and targeted approach across a number of themes including Sustainability-active travel and air quality.

- 5.7.5. HEYL complements and enhances the statutory Early Years Foundation Stage (EYFS) framework, providing further focus on children, families and staff health and wellbeing. There are 4 levels of Awards: HEYL First Steps, Bronze, Silver and Gold. HEYL can be used as an improvement tool to support practice in all Early Years settings including active travel:
  - Active travel is supported and encouraged, both for journeys to and from the setting and for trips (e.g. walking, scooting)
  - The setting is signed up to receive air quality alerts from www.airtext.info/alerts
  - There are activities and information available for parents and carers to support sustainability including: active travel, recycling or energy saving
  - Practitioners are able to discuss and advise parents and carers on active travel
- 5.7.6. The full programme is due for official launch in spring 2018 which is intended to reach all 13,000+ settings and providers of childcare across London.

#### 5.8 FUNDING OPPORTUNITIES

5.8.1. A wide range of potential funding sources are available and should be considered to progress some of the measures outlined above, as set out in the figure below.

Figure 10 – Summary of funding opportunities



5.8.2. Below, we discuss each of these in turn and set out the criteria associated with obtaining these funding opportunities, to enable the borough / schools to understand what measures they could progress with the funding opportunities that exists.

#### **Local Implementation Plan (LIP)**

5.8.3. A primary source of funding is linked to the Local Implementation Plan (LIP) 3 that will provide spending from April 2019 until April 2020, with bidding closing in October 2018. The guidance on bidding specifically references the need to improve air quality at schools:

'2.34 In the short- to medium-term, there must be a particular focus on action to reduce air, pollution, reducing exposure to it and tackling pollution hotspots, which boroughs should support through their LIP. Locations that have large numbers of vulnerable Londoners, such as schools, should be prioritised for action. In particular, the boroughs have an important role in ensuring recommendations from the Mayor's school air quality audit programme are implemented, and LIP funding can be directed at both the audits and the delivery of measures.'

- 5.8.4. It is expected that recommendations from the audits can be implemented by the London boroughs using funding from TfL's Local Implementation Plan (LIP) funding stream, but this is subject to boroughs prioritising this area. It is ultimately at the discretion of the borough to follow this guidance and allocate money to fund the measures outlined above.
- 5.8.5. Whilst the Mayor has allocated funding for the first 50 audits, he expects the London boroughs to roll this out so that every school that is located in an area of high pollution can benefit from this approach. LIP funds are a source of funding for this, and guidance is being developed, alongside an audit toolkit and template, to be used locally to complete school air quality audits for other schools.

#### **Mayor's Air Quality Fund (MAQF)**

- 5.8.6. The MAQF is a £20 million fund, over ten years to support new projects by London boroughs to improve air quality. The first round of funding supported a wide range of projects, including: freight consolidation, green walls, low emission vehicles, reducing pollution from construction sites and digital signage to reduce engine idling.
- 5.8.7. In summer 2018, the third round of MAQF funding will open for applications (for projects commencing in April 2019).

#### Section 106 / Community Infrastructure Levy (CIL)

- 5.8.8. Section 106 (S106) agreements and Community Infrastructure Levy (CIL) are potential sources of funding towards measures to address local air pollution.
- 5.8.9. S106 agreements, also known as planning obligations, are legal agreements made between local authorities and developers, and designed to address issues that new developments may cause or worsen on local infrastructure. The content of a S106 agreement is agreed during the consultation period of the planning application and the agreement is prepared by the council's solicitor.
- 5.8.10. A Community Infrastructure Levy (CIL) is a planning charge introduced by the government via the Planning Act 2008. It provides a means of ensuring that a new development contributes to the cost of the infrastructure that the development will rely on, such as schools and roads.

5.8.11. The levy applies to most new buildings and charges are based on the size and type of the floor space being created. The idea behind the CIL is that it's fairer, faster and more certain than the system of S106 planning obligations, which are negotiated on a case-by-case basis and that

contributions can be sought in accordance with local

policy objectives.

#### **Liveable Neighbourhoods**

5.8.12. A Liveable Neighbourhood scheme will deliver attractive, healthy and safe neighbourhoods for people and involves changes to improve conditions for walking and cycling and reducing traffic dominance – all of which can play a part in reducing air pollution. The types of measures that can be funded via this programme may include new pedestrian crossings, a network of good cycle routes, redesigned junctions, restrictions on motor traffic in town centres as well as wider improvements against each of the ten Healthy Streets Indicators.



5.8.13. The programme has a budget totalling £85.9m over the five financial years (2017/18 – 2021/22), excluding the funding for the remaining Major Schemes that will be completed during this period. Although costs will vary considerably from scheme to scheme, it is expected that TfL contributions for most schemes will fall within a range of £1m to £10m, with the majority probably under £5m.

#### Department for Environment Food & Rural Affairs (Defra) Air Quality Grant Scheme

- 5.8.14. Defra's air quality grant scheme provides funding to eligible local authorities to help improve air quality. The scheme helps local authorities to make air quality improvements and to meet their statutory duties under the Environment Act 1995. It has awarded over £52 million in funding to a variety of projects since it started in 1997.
- 5.8.15. It is noted that the applications for 2017 to 2018 has now passed (December 2017) but it is recommended that Local Authorities submit future applications to implement some of the measures outlined within this report. It is noted that LA's have previously successful applied for funding some behavioural / awareness raising measures. For example, the London borough of Islington was awarded £50,000 as part of a school focussed awareness and engagement campaign.

#### **Department for Education (DfE)**

- 5.8.16. There may be scope for delivering some of the measures identified through DfE funding for school buildings and land, including capital funding for schools and academies, such as the Condition Improvement Fund, Priority School Building Programme, Early Years Capital Fund.
- 5.8.17. Additionally, the Salix Energy Efficiency Loan Scheme provides funding for schools and colleges through DfE, to reduce energy costs through the installation of energy efficiency technologies.

  This funding would apply to measures designed to reduce emissions through improving building energy use such as replacing an older boiler with a heat pump, or increasing building insulation. To receive funding a project would need to save energy as

well as improve air quality, and energy savings would need to have a payback period of eight years or less. In addition, the project must not exceed a maximum cost of £200 per tonne of CO<sub>2</sub> saved.

#### **Greener City Fund**

- 5.8.18. The Mayor's Greener City Fund (www.london.gov.uk/greenercity) includes a range of programmes to create and improve green spaces and encourage tree planting in London. This is part of the Mayor's commitment to making a London a National Park City.
- 5.8.19. Two grant schemes, offering grants between £5,000 and £50,000 are open to applications from schools:
  - Community Tree Planting Grants will support applicants to plant trees and help improve children's access to nature. This includes supporting tree planting in areas where there are currently low levels of tree cover, or where trees could help tackle issues such as air pollution. The next funding round will open in spring 2018 for projects to take place in the winter 2018/19.
  - Community Green Space Grants aim to improve and increase green space across London, and can include greening playgrounds or routes to school, or natural play space for children. The next funding round will open in summer 2018 for projects to take place in 2019.

#### RE:FIT

- 5.8.20. RE:FIT London is jointly funded by the GLA and the European Union European Regional Development Fund, and is helping to achieve the Mayor's aim for London to be a zero carbon city by 2050. The programme is designed to help public sector organisations save carbon, energy and money by retrofitting buildings to make them more energy efficient, from simple measures like lighting and controls to solar panels. Since it was established in 2009 the programme has not only reduced carbon emissions, but also resulted in large guaranteed energy savings (typically around 15-25%).
- 5.8.21. The RE:FIT London Programme Delivery Unit is an expert team which provides free end to end support to deliver projects.
- 5.8.22. The RE:FIT framework of energy service companies saves time and resources for organisations that are procuring retrofit services and works and because it is an energy performance contracting framework guarantees energy and cost savings. Schools in particular benefit from being able to procure through this framework via a fast-track route. Further information is available at <a href="https://www.london.gov.uk/refit">www.london.gov.uk/refit</a>

#### **TfL STARS Reward Scheme**

5.8.23. Whilst there is no specific funding attached to STARS, as gaining STARS accreditation helps boroughs to achieve their targets for reducing school related car travel, and increasing cycling and walking, they often choose to link it to incentives – such as local grant funding through their LIP programmes and priority access to other opportunities.

- 5.8.24. It is important for boroughs to highlight that a possible benefit of getting STARS Accreditation is that it will potentially enable them to access funding for a variety of measures that contribute towards improving air quality and health. In broad terms, funding can be secured if the proposed measure:
  - Promotes one aspect of safer and smarter travel choices (walking, cycling, scooting, safer / smarter driving, public transport and road safety).
  - Helps the school reduce congestion (and pollution) in the vicinity of the school.
- 5.8.25. Ideas include, but are not limited to:
  - Training pedestrian skills, scooter safety, balance bike, cycling
  - Cycling storage, helmets, pool bikes, bike market, Dr Bike
  - Resources sustainable travel and road safety books, reflective and fluorescent products
  - Staffing supply cover to allow STP staff training and workshop attendance.
- 5.8.26. It is increasingly important that boroughs seek to create a portfolio of funding opportunities, and with that in mind other potential funding sources include:
  - Local Clinical Commissioning Groups.(CCG) https://www.nhscc.org/ccgs/
  - Health and Wellbeing Boards: https://www.gov.uk/government/uploads/system/uploads/attachment\_data/file/2152 61/dh\_131733.pdf
  - Charitable Trusts
  - Local business funding
  - Consortium approach pooling funding with other boroughs and achieve economies of scale

#### **Other Funding Sources**

- 5.8.27. There are several grant funding bodies who may be interested in funding recommendations particularly if a borough links up with a community organisation https://www.dsc.org.uk/category/fundraising/funding-sources/
- 5.8.28. Boroughs could also seek to influence the Joint Strategic Needs Assessment process undertaken by Health and Well Being Boards and Directors of Public Health. This is the process which looks at local clinical, health and well -being population needs, and on which CCGs base their funding priorities.

#### Other sources of funding for green infrastructure

5.8.29. Potential sources of funding for green infrastructure in schools include:

- The Tree Council's **Trees for Schools** programme offers grants between £100 and £700 to fund tree planting www.treecouncil.org.uk/grants/trees-for-schools
- The Woodland Trust offers free trees for schools www.woodlandtrust.org.uk/get-involved/schools/trees-for-schools/
- The **Gregg's Foundation Environmental Grants** offer up to £2,000 for projects that improve the physical environment in a way that will improve people's lives, including in schools where the project is accessible to the wider community www.greggsfoundation.org.uk/environmental-grant
- **Tesco Bags of Help** offer up to £4,000 to a wide range of projects, including environmental improvements to school grounds www.groundwork.org.uk/Sites/tescocommunityscheme
- The Big Lottery Fund's Awards for All programme offers up to £10,000 for a wide range of projects that "improve the places and spaces that matter to communities", including schools <a href="https://www.biglotteryfund.org.uk">www.biglotteryfund.org.uk</a>
- Learning Through Landscapes Nature Grants Scheme —grants will re-open in Spring 2018 <a href="https://www.ltl.org.uk/naturegrants">www.ltl.org.uk/naturegrants</a>
- Trees for Cities are a charity able to match-fund the remaining shortfall after the financial contribution towards the project from the land owner. Their most notable schools programme is the Edible Playgrounds programme, which includes the design and creation of an edible teaching garden space within school grounds. Their other programmes include School Greening projects (mini forest style spaces, wildlife areas, biodiversity features) and Trees for Schools, a programme funded by Defra and delivered in partnership with the Woodland Trust. <a href="https://treesforcities.org/projects/schools/">https://treesforcities.org/projects/schools/</a>
- Groundwork London are an environmental regeneration charity specialising in community-based green interventions and behaviour change, with a team of Landscape Architects and community officers who can support schools in designing and implementing green interventions, supporting the curriculum and taking a 'whole school' approach to understanding air quality. They also manage programmes that could offer funding for schools in considering their interventions, and fundraising support. Contact <a href="londonairquality@groundwork.org.uk">londonairquality@groundwork.org.uk</a>, <a href="https://www.groundwork.org.uk/london">www.groundwork.org.uk/london</a>.

#### **School Community Led Fund Raising Initiatives**

5.8.30. As well as the specific funding opportunities outlined above, there is an important role for the School, Ward Councillors, the Parent's Teachers Association (PTA) and School Governors, both in a lobbying and leadership capacity, and as vehicles for fundraising to support and promote particular measures and initiatives.

#### 5.9 MONITORING

5.9.1. An important outcome of the school air quality audits will be in assessing the effectiveness of different schemes and initiatives implemented, so that the findings can be used to continually update and refine the toolkit of measures for use in future audits.

- 5.9.2. Whilst it will likely prove difficult to disaggregate the impact of a range of measures when implemented simultaneously, by recording this information across all participating schools in London, and pooling the findings, it will provide some useful overall insights into what types of solutions work best in practice amongst a given set of conditions.
- 5.9.3. In order to undertake these assessments and build on the existing evidence available, it will be essential to establish an effective baseline dataset, and plan a programme of monitoring post implementation of any measures. This monitoring may include a wide range of metrics including surveys, traffic information, and air quality monitoring. The scope for monitoring should be proportionate to the extent of the problem and the scale of the investment.
- 5.9.4. Where possible such monitoring should cover:
  - Key pollutants (NO<sub>x</sub>, PM<sub>10</sub>, PM<sub>2.5</sub>), and/or
  - a range of other suitable metrics (i.e. travel to school mode shares, STARS and Healthy Schools accreditations, traffic counts (as a proxy for road transport emissions), school buildings and boiler conditions, surveys and behavioural responses of parents/staff).
- 5.9.5. The Mayor recently announced the trial of new air quality monitoring sensors in hundreds of hot spots across London, including schools, as well as fleet of mobile sensors, which if successful may be used to monitor localised air quality around the school, in addition to the network of existing monitors when already located near the school.
- 5.9.6. The GLA will be seeking to maintain the dialogue with boroughs, and to facilitate the sharing of findings and experiences as different measures and initiatives are implemented following the audits. This will enable an assessment of their effectiveness in reducing sources of, or exposure to, local air pollution. It is envisaged this will take place 6-12 months after the audit programme is concluded.

# **Chapter 6 – Next Steps**

#### 6 NEXT STEPS

- 6.1.1. Based on our experiences in undertaking the audit, we found there to be a passionate group of individuals representing both the school and the borough council, who were eager to make a difference, and enthusiastic about delivering a range of solutions to improve local air quality for the children, and the wider community as a whole.
- 6.1.2. The borough and key stakeholders should investigate the scope for rapidly delivering key measures from the recommendations, in order achieve a combination of quick win improvements for the school, but also



- thinking more holistically about how some of the medium to longer term recommendations can be progressed, to deliver transformational change, to the lasting benefit of future generations.'
- 6.1.3. By participating in this audit the following steps have been completed:
  - Identified the sources of outdoor air quality and potential exposure by primary school children.
  - Engaged school communities, including in a review of their TfL STARS travel plan, educating stakeholders about the impacts of air pollution and providing recommendations on activities, initiatives and policies that the primary school could implement to further reduce emissions and/or exposure.
  - Engaged with the borough to inform the feasibility of the proposed recommendations.
  - Recommendations for the boroughs consideration and future implementation.
- 6.1.4. In order to take forwards the recommendations identified within this report, the borough council will need to continue to work closely with the school and local community, building on the relationships already in place.
- 6.1.5. A wide range of potential funding sources are identified within the report, and borough councils and schools are encouraged to apply for these where appropriate to maximise the potential for delivering the recommendations.
- 6.1.6. The School and wider school community, including School Governors, have an important leadership role in ensuring that measures to reduce exposure and emissions are included in the school's strategic plan.
- 6.1.7. STARS is an ongoing process, and the school should continue working towards the targets they have set, and continue adding to their air quality related activities, and uploading evidence to contribute towards achieving and sustaining higher levels of accreditation.
- 6.1.8. An important outcome from this project will be to build on our knowledge of how effective different measures prove to be over time, so that the findings can be used to continually update and refine the toolkit of measures for use in future audits.
- 6.1.9. We also hope that the borough and school will come together as part of a wider School Air Quality forum, to share their experiences with other boroughs and schools facing similar challenges.

- 6.1.10. A wide range of guidance and useful literature is available to support further studies, schemes or initiatives with the aim of improving local air quality:
  - GLA Local Authorities and Air Quality A summary of action taken by London boroughs to improve air quality -<a href="https://www.london.gov.uk/sites/default/files/borough\_air\_quality\_report\_2017\_fingough\_air\_quality\_report\_2017\_fingough\_air\_quality\_report\_2017\_fingual\_2.pdf">https://www.london.gov.uk/sites/default/files/borough\_air\_quality\_report\_2017\_fingual\_2.pdf</a>
  - GLA Updated Analysis of Air Pollution Exposure in London <a href="https://www.london.gov.uk/sites/default/files/aether\_updated\_london\_air\_pollution\_exposure\_final\_20-2-17.pdf">https://www.london.gov.uk/sites/default/files/aether\_updated\_london\_air\_pollution\_exposure\_final\_20-2-17.pdf</a>
  - British Lung Foundation Air Pollution Guidance for School Staff (<a href="https://neu.org.uk/system/files\_force/publication-files/NEU%20BHF%20air%20pollution%20guidance%20FINAL.PDF?download=1">https://neu.org.uk/system/files\_force/publication-files/NEU%20BHF%20air%20pollution%20guidance%20FINAL.PDF?download=1</a>
  - **DfE** Guidelines on ventilation, thermal comfort, and indoor air quality in schools
  - Better Places for People (World Green Building Council) Indoor Air Quality at Schools

# **Appendix A – The Mayor's commitment to improving air quality: Key Documents**

### The Mayor's commitment to improving air quality: Key Documents

The Mayor is implementing a significant programme of measures to reduce London's deadly air pollution and protect the health and wellbeing of all Londoners, enshrined within the following key documents:

- The London Environment Strategy a bold and ambitious strategy, with a particular focus on air quality. This is the first strategy to bring together approaches to every aspect of London's environment, including: air quality, green infrastructure, climate change mitigation and energy, waste, adapting to climate change and ambient noise.

  https://www.london.gov.uk/sites/default/files/london\_environment\_strategy\_\_\_draft\_for\_public\_consultation.pdf
- The Draft London Plan published in November 2017, places a considerable emphasis on air quality, with policy S|1 stating that London's air quality should be significantly improved, and exposure to poor air quality, especially for vulnerable people, should be reduced. <a href="https://www.london.gov.uk/what-we-do/planning/london-plan">https://www.london.gov.uk/what-we-do/planning/london-plan</a>
- The Mayor's Transport Strategy 2018 The Mayor has set out ambitious plans to improve transport in London over the next 25 years in his draft Transport Strategy. It includes record investment in new and improved rail, tube and bus services, an unprecedented focus on walking and cycling, and a commitment to make the entire transport system zero-emission by 2050. <a href="https://www.london.gov.uk/sites/default/files/mayors-transport-strategy-2018.pdf">https://www.london.gov.uk/sites/default/files/mayors-transport-strategy-2018.pdf</a>
- Expanding the Ultra Low Emission Zone (ULEZ) and tightening the Low Emission Zone (LEZ) https://consultations.tfl.gov.uk/environment/air-quality-consultation-phase-3b/user\_uploads/suporting-information-document-updated-12.12.17.pdf

A wide range of further information, guidance, funding and useful literature is available to support further studies, schemes or initiatives with the aim of improving local air quality, including, but not limited to:

- Local Authorities and Air Quality A summary by the GLA of action taken by London boroughs to improve air quality https://www.london.gov.uk/sites/default/files/borough\_air\_quality\_report\_2017\_final\_2.pdf
- Updated Analysis of Air Pollution Exposure in London GLA <a href="https://www.london.gov.uk/sites/default/files/aether\_updated\_london\_air\_pollution\_exposure\_final\_20-2-17.pdf">https://www.london.gov.uk/sites/default/files/aether\_updated\_london\_air\_pollution\_exposure\_final\_20-2-17.pdf</a>
- British Lung Foundation Air Pollution Guidance for School Staff (<a href="https://neu.org.uk/system/files\_force/publication-files/NEU%20BHF%20air%20pollution%20guidance%20FINAL.PDF?download=1">https://neu.org.uk/system/files\_force/publication-files/NEU%20BHF%20air%20pollution%20guidance%20FINAL.PDF?download=1</a>
- Guidelines on ventilation, thermal comfort, and indoor air quality in schools DfE https://www.gov.uk/government/consultations/ventilation-thermal-comfort-and-indoor-air-quality-in-schools
- Better Places for People (World Green Building Council) Indoor Air Quality at Schools http://www.worldgbc.org/sites/default/files/Better%20Places%20for%20People%20-%20Schools%20Briefing%20Notes%20-IAQ.pdf
- Air quality alerts Each school has been provided with further information via email on what the
  alert means, and how to reduce pupils' personal exposure <u>AirQualityLondon@london.gov.uk</u>
- Control of Dust and Emissions during Construction and Demolition SPG prepared by the GLA, which includes requirements for construction sites to monitor air quality and share the results with the borough <a href="https://www.london.gov.uk/what-we-do/planning/implementing-london-plan/supplementary-planning-guidance/control-dust-and">https://www.london.gov.uk/what-we-do/planning/implementing-london-plan/supplementary-planning-guidance/control-dust-and</a>
- The Mayor's Greener City Fund <u>www.london.gov.uk/greenercity</u>
- RE:FIT London jointly funded by the GLA and the European Union European Regional Development Fund, and helping to achieve the Mayor's aim for London to be a zero carbon city by 2050 as part of the Mayor's £34m Energy for Londoners programme. The programme is designed to help public sector organisations save carbon, energy and money by retrofitting buildings to make them more energy efficient. The RE:FIT framework of energy service companies saves time and resources procuring retrofit services and works. Schools in particular benefit from being able to procure through this framework via a fast-track route. Further information is available at <a href="https://www.london.gov.uk/refit">www.london.gov.uk/refit</a>

MAYOR OF LONDON

# **Appendix B – Audit Template**

## **SCHOOL AIR QUALITY AUDIT TEMPLATE**

## School Name:

Address:

**Key Telephone Contact:** 

**Key Email Contact:** 

**Head Teacher:** 

School Staff (name/role):

School Staff (name/role):

School Staff (name/role):

Borough Name:

Sub-region:

Borough AQ Officer:

Borough TP Officer:

**Borough School Transport Officer:** 

WSP Auditor/s:



Audit Date:

Audit Time:

Weather Conditions:

Any exceptional circumstances:

Notable Events/ Traffic incidents:

## **Background Information**

- 1. Pupil Numbers:
- 2. Building Description
- 3. School Building Age
  - a. Any extensions (building age)
  - b. Any planned growth?
  - c. BREEAM rating (if available)
- 4. Mode share and trip numbers, recent trends
  - a. Walk
  - b. Cycle
  - c. Public Transport
  - d. Car
  - e. Other

- 6. Local Area Type
  - a. City Centre
- b. Major Centre
- c. Metropolitan Centre

- d. Suburban
- e. Residential
- 7. Road Type
- a. TLRN Road
- b. Main Road
- c. Near Main Road
- d. Residential Street
- e. Cul-de-sac
- 9. Proximity to Road

Distance to largest adjacent road (m):

8. Street Type (Movement/Place)



10. Context Notes from School/Borough:

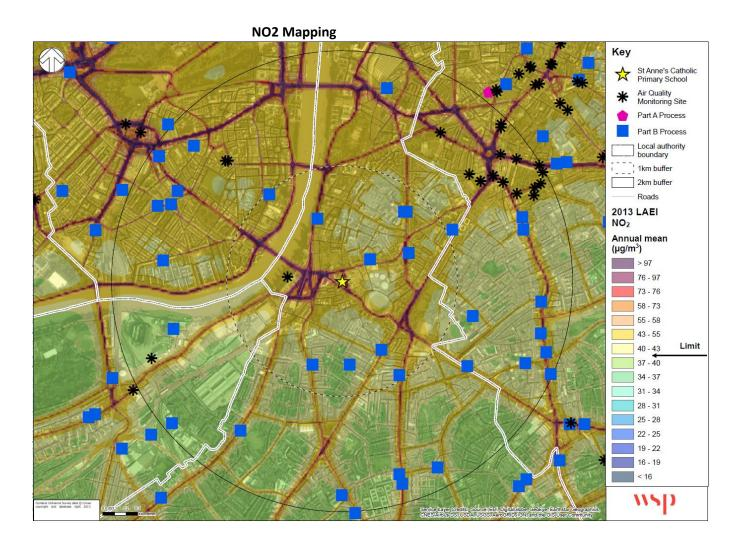
5. STARS status:



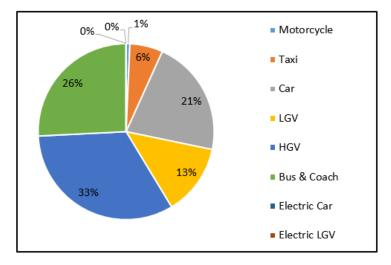




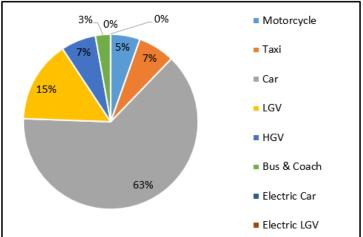
#### **AIR QUALITY MODELLING RESULTS**



#### Road Transport Emissions – Split by Source Sector



#### Road Transport Volumes (Split by Type)



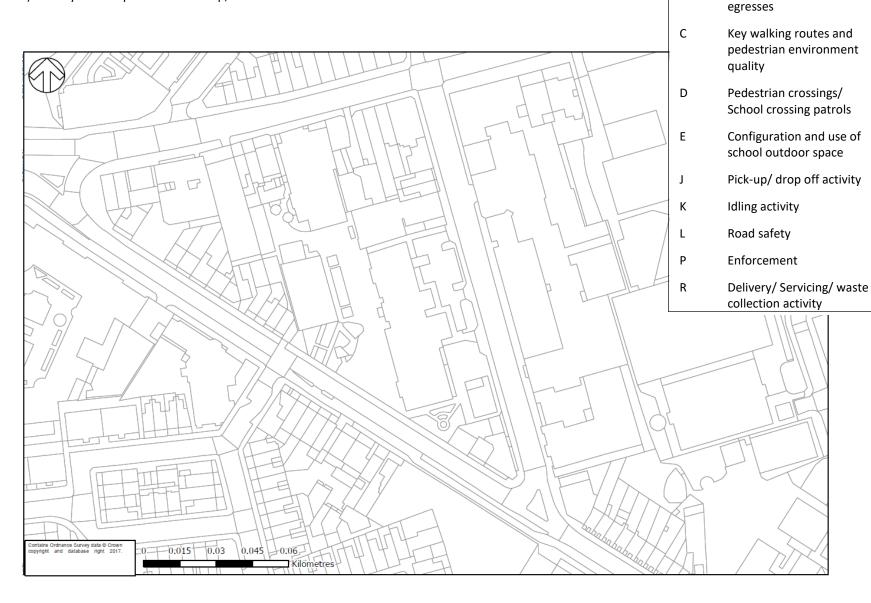






#### SCHOOL GROUNDS AUDIT CHECKLIST

- 1) Work through checklist Label each observation/issue with applicable letter (A, B, C)
- 2) Add number prefix if multiple (A1, A2)
- 3) Verify context plan i.e. bus stop, tube station locations



**School Grounds Checklist** 

Vehicle access & egresses T

Pedestrian access &

Α

В

School Visitor parking

School Staff parking

School Vehicles (i.e.

Cycling environment

Minibus)

quality

barriers

site energy generating plant

sources

Other Parking

Extent of Trees/

Emissions from on-

Localised industrial

Construction activity

Street canyons

Shrubs/ Green

S

U

٧

Υ

Z

SCHOOL GROUNDS OBSERVATION NOTES	Source (i.e. factors influencing output of harmful emissions)	Exposure (i.e. factors influencing movement of children through an area, or waiting in an area)	Feedback Notes (i.e. from consultations, during observations/brainstorming session)

#### SCHOOL APPROACHES AUDIT CHECKLIST

- 1) Work through checklist Label each observation/issue with applicable letter (A, B, C)
- 2) Add number prefix if multiple (A1, A2)
- 3) Verify context plan i.e. bus stop, tube station locations



- **School Approaches Checklist** С Key walking routes and pedestrian environment quality Pedestrian crossings/ School crossing D patrols Other pedestrian waiting spaces F G Traffic volumes, flow and composition Н Congested junctions Road widths, speed limit and traffic calming measures Pick-up/ drop off activity J Κ Idling activity L Road safety Μ Road access restrictions Ν School Keep Clear hatching 0 Waiting and Loading restrictions Р Enforcement Q Bus stops/ Coach stops Delivery/ Servicing/ waste collection activity R S School Visitor parking Т School Staff parking School Vehicles (i.e. Minibus) U ٧ Other Parking W On-street parking restrictions Χ Key nearby attractors/ traffic generators Υ Cycling environment quality Extent of Trees/ Shrubs/ Green barriers Ζ Emissions from off-site energy generating plant Localised industrial sources
  - Construction activity
  - # Street canyons

SCHOOL APPROACHES OBSERVATION NOTES	Source (i.e. factors influencing output of harmful emissions)	Exposure (i.e. factors influencing movement of children through an area, or waiting in an area)	Feedback Notes (i.e. from consultations, during observations/brainstorming session)

## **EXTERNAL CHECKLIST FACTORS – GUIDANCE FOR AUDITORS**

Ch	ecklist Factors	Description	School Grounds	School Approaches
Α	Vehicle access & egresses	Level of activity (indic % of total movements)	Х	
В	Pedestrian access & egresses	Level of activity (indic % of total movements)	Х	
С	Key walking routes and pedestrian environment quality	Pedestrian Desire lines catered for? Footway widths (distance of peds from carriageway). Barriers/ obstacles to walking? Lighting? Public realm quality? Pedestrians from all walks of life? Shade and shelter? Places to stop and rest? Not too noisy? People feel safe? Things to see and do? People feel relaxed?	х	x
D	Pedestrian crossings/ School crossing patrols	Proximity to emissions sources? Safety. Convenience. Routed over crossing in proximity to traffic emissions? Wait time? Maintenance condition? Personal safety? Accessibility?	х	x
E	Configuration and use of school outdoor space	Playgrounds, outdoor spaces. Proximity to emissions sources, particularly where children are exposed for longer durations. Where do children spend time outside, during breaks, PE, queuing, off-site? Differ by age groups?	Х	
F	Other pedestrian waiting spaces	i.e. outside the school gates, other areas children/parents wait		Х
G	Traffic volumes, flow and composition	HGVs? LGVs? Taxis? ULEVs? Nature of flow – speed, stop-start?		х
Н	Congested junctions	Congested - resulting in queuing vehicles, stop-start traffic and additional emissions?		х
ı	Road widths, speed limit and traffic calming measures	Conducive to speeding, long crossing distances? Hostile/ unsafe?		х
J	Pick-up/ drop off activity	Drop off location/ activity	х	х
Κ	Idling activity	Where do vehicles idle, type, approx age, time, duration	Х	х
L	Road safety	Illegal or undesirable manoeuvring, pedestrian accident data	Х	х
M	Road access restrictions	Pedestrian Zones? No Motor Vehicles? Time based access restrictions?		х
Ν	School Keep Clear hatching	Where? Observed/ enforced?		X
0	Waiting /Loading restrictions	Single, double yellow lines? Kerb blips? Signage		х
Р	Enforcement	How well are restrictions obeyed/ enforced?		Х
Q	Bus stops/ Coach stops	Where do vehicles stop, type, approx age, time, duration? Which are used by children, where do children wait?		х
R	Delivery/ Servicing/ waste collection activity	Delivery to school or other site? Vehicle types, routing, timings, goods, locations	X	х
S	School Visitor parking	Where, how many, vehicle mix, active during visit	Х	х
Т	School Staff parking	Where, how many, vehicle mix, active during visit	Х	x
U	School Vehicles (i.e. Minibus)	Where, how many, vehicle mix, active during visit	Х	Х
٧	Other Parking	Nearby Resident/ P+D/ Business. Parking On-street/ off-street? Utilisation? Activity?	X	x
W	On-street parking restrictions	Resident Permit holder only? Business Permit holder? P+D? Unrestricted?		х
х	Key nearby attractors/ traffic generators	i.e. employment, supermarkets, shops, stations		х
Υ	Cycling environment quality	Cycle parking? Evidence of demand? Cycle friendly/hostile? Cycle routes?	Х	х
Z	Extent of Trees/ Shrubs/ Green barriers	Presence of planting and screening from roads	х	х
*	Emissions from on-site/ off-site energy generating plant	Gas-fired boilers and CHP Units	х	х
+	Localised industrial sources	Look out for additional part B sources not mapped – i.e. Dry cleaners, takeaway's etc. Car garages – painting cars	х	Х
!	Construction activity	Are there any construction sites? Construction traffic routing? Visible dust? Visible dust suppression/monitoring in place?	х	х
#	Street canyons	Where building height on both sides of the road is greater than road width	Х	х







# SCHOOL BUILDING AUDIT CHECKLIST



Mark on plant room (i.e. Boiler Room).

Internal Layout	
Layout of building – class rooms and other rooms and exposure to emissions sources	Mark onto map – classrooms/assembly hall/staff room i.e. you could have store rooms or staff offices nearer the roads rather than classrooms. Class room windows fronting
	onto main road?

Heating	
Heat source type	e.g. gas boiler, heat pump, biomass boiler (wood fired, pellet fired, bio-diesel). Back up diesel generator?
Number	e.g. 3
Heating only or heating & hot water?	
Central or Distributed	i.e. single plant room or smaller local boilers
If central, common flue	i.e. do all the boilers run into a single large flue, or multiple small flues







Height of flue?	Take a picture
	Short - <1m (i.e. similar to domestic boiler length of flue) Medium — 1m to 2m (small to medium commercial boiler size of flue) Tall — >3m (for larger boilers)
Boiler age	
Boiler manufacturer	
Boiler model	
Boiler Rating (kW output)	
Insert picture of rating plate  Serial Number 32217 Model Number Shellbol Mk.II Output 3,000 kg/h Design pressure 19 bar Maximum working pressure Hydraulic test pressure 28.5 bar Date of test 26/03/91 Design standard BS EN 12953 Class 1 Inspection authority British Engine  Manufactured by Boilermakers Ltd.	Take a picture – includes info on boiler age, manufacturer, model, rating.
Boiler condition	(fair, poor, excellent etc.)
Supply fan? Variable speed?	(Sending air into boiler)
Boiler control system	Advanced (digital, PC) or manual?
Air Conditioning?	If so is it used – at what times of year and how frequently?
Local Heaters?	Standalone heaters around the school?
Are these used?	(e.g. in sports hall)
If yes, what kind?	Convection (warm air blower), radiant?
Fuel source	Gas or electric
Flue system	I.e. flue to outside building?
Control system	Simple, or advanced (e.g. tied to PC)
Maintenance Regularity	







Ventilation	
Form	i.e. centralised (air handling units), passive (windows)
If windows then	Do any of the classroom windows which are regularly opened for ventilation or cooling purposes, front onto pollution sources (i.e. main roads)?
If centralised system then	i.e. air handling units?
An air handling unit; air flow is from the right to left in this case. Some AHU components shown are  1 – Supply duct 2 – Fan compartment 3 – Vibration isolator ('flex joint') 4 – Heating and/or cooling coil 5 – Filter compartment 6 – Mixed (recirculated + outside) air duct	Single or multiple?
Fed from boiler or direct fired?	
Filters in place and changed regularly	should have bag and screen filters, changed at least every 6 months or on pressure difference
Air intake location	roof level?
Air intake suitable	clear of other vents, heat sources, extract outputs?
General condition of system	appears in good condition, average, dilapidated?
Extract from classrooms?	
Recirculation of extract air?	If so how much.







Control system	manual, PC (i.e. building management system)
Variable speed supply & extract?	Speed control on internal CO2 basis or temperature?

Hot Water	
Same as above or separate system?	
If separate:	
Gas or electric?	
Central or local?	i.e. one large central system or lots of small local water heaters
Control system?	i.e. timer, thermostat?
Well insulated?	must be greater than 25mm, ideally around 50mm on tank and pipework

Kitchen	
Extract system in place?	most likely extract from e.g. hobs
Extracts to	Should exit to roof
Filtered?	Should have local filters for great if above hobs
Control System	Always on? On timed control?

Internal Conditions	
Incidence of overheating	Occasional/regular/severe + temperature
Fresh Air	Does it feel "stuffy"? Need more fresh air?
Green plants within building?	If so, where?
Damp or mould present?	If so, where and to what extent?

Comments			







### **STAKEHOLDER DISCUSSION POINTS:**

1)	Is there anything you would like to add or comment on regarding our recorded observations? Where do children spend time outside, during breaks, PE, queuing, off-site? Differ by age groups?
2)	Any comments on recent trends/ issues regarding travel to school? Travel patterns of children and parents etc.
3)	What do you feel are likely to be key sources of emissions in and around the school?
4)	Where do you feel exposure to poor air quality is greatest in and around to school?
5)	Key initiatives already underway to promote sustainable travel and reduce emissions? Which have worked well? Which haven't?
6)	What more could the school do to lessen incidents of exposure and reduce sources of emissions?
7)	Based on the toolkit of measures, and the findings of the observations and analysis, what are the top 3 measures you would prioritise for the school?
8)	What sources of funding do you feel may be available to contribute towards localised schemes to address poor air quality at the school?
9)	Is there any planned growth at the school (in terms of number of pupils or the school building/grounds?
10)	Are there any notable committed developments planned in the local area?
11)	To what extent do you feel issues relating air quality are well understood by the children, parents, teachers, local community, borough officers and decision makers?
12)	Are you aware of the air quality related lesson materials available?
13)	Any other activities or behaviours not observed today you would wish to highlight?





14) Can you provide us with a copy of the deliveries log for the week of the audit?



### **STAKEHOLDER FEEDBACK NOTES:**







# **Appendix C – Engagement Material**

# Supporting material for Air Quality related lessons

Bespoke material for each school is provided to add value to lessons with a focus on air quality and the environment, including:

- Map of air pollution at the school;
- Pie charts summarising the type of traffic near the school and how much air pollution is produced by which vehicles.

For example, this information could be used in conjunction with LSx Part 2: Investigating Air Quality whereby the objectives are listed as:

- Collecting scientific evidence
- Carrying out fieldwork investigations
- Making a labelled field sketch

The bespoke air quality modelling outputs for each school can add value to the lesson plan by being used to summarise the 'baseline' conditions prior to any measures being implemented and to identifying areas to target fieldwork investigations.

The pie charts illustrating the type of traffic near the school and how much air pollution is produced by which vehicles can contribute towards LSx Part 4: Action Planning whereby pupils learn about:

- How decisions and actions can affect the quality of people's lives
- Different ways in which people can improve their environment
- How to present a persuasive argument
- To make real choices and decisions

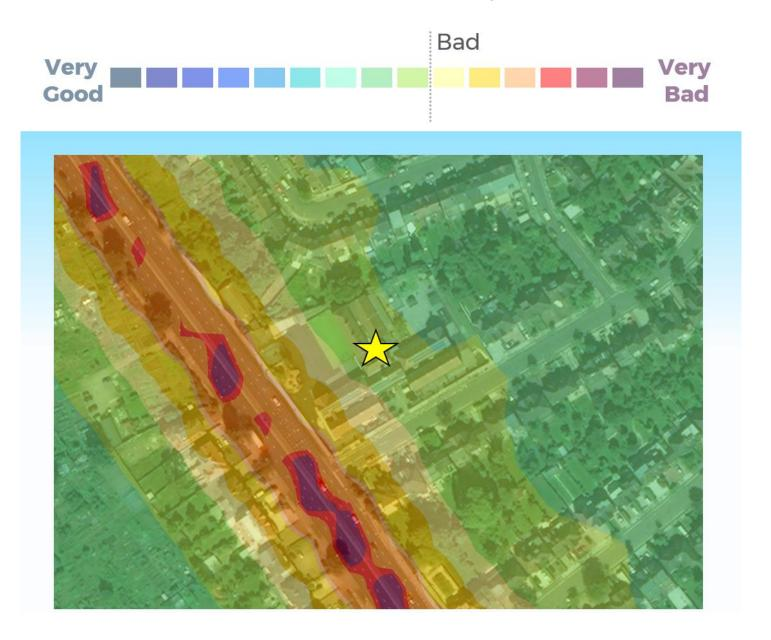
An understanding of how you travel to / from school (as well as other non-school related journeys) and the impacts it has on air quality can provide them with knowledge to travel via active means i.e. walking, scooting and cycling where possible.

The above can be linked to the National Curriculum, namely Science, Geography, PSHE / Citizenship and English Speaking and Listening. It is recommended that these lessons / materials are delivered by teaching staff as part of wider initiatives, such as National Clean Air Day.

### **Relevant Links:**

- LSx: http://www.lsx.org.uk/get-involved/schools/
- National Clean Air Day: <a href="https://www.cleanairday.org.uk/">https://www.cleanairday.org.uk/</a>
- London Curriculum: https://www.anewdirection.org.uk/what-we-do/london-curriculum

# **Wessex Gardens Primary School**



# **Wessex Gardens Primary School**

Chart 1 - Traffic near Chart 2 - Air pollution by Key traffic near the school the school Motorcycle 3%\_1%\_0%\_0%\_2% 0% 1% 0% ■ Taxi 8% 11% 14% ■ Car 12% Vans Lorries 18% Buses & Coaches 40% ■ Electric Car 74% 16% ■ Electric LGV

Contact <u>x@london.gov.uk</u> to receive the accompanying PowerPoint slides for your school.



Introduction to air pollution (20-30 minutes)

- Interactive presentation highlighting the issue of poor air quality, the causes, the impacts, and the types of measures that can have a positive impact on reducing poor air quality.
- Suitable for KS1 and KS2, with supplementary points for KS2.
- Use the discussion questions on each slide to encourage the children to volunteer their own ideas.
- Then reveal the answers, see if they got them all, and explain any they may have missed.



### KS1/KS2

- It can be hard to describe can't it?
- It is made up of fumes (gas or smoke) and dust in the air.
- · Sometimes you can see it or smell it.
- They are made up of gases, and tiny particles too small to see with the human eye.

### KS2

- Nitrogen Dioxide (fumes/ gases)
- 'Particulate matter' or PM. The two main types are PM<sub>10</sub> and PM<sub>2.5</sub>.
- Really small particles you could fit 40 PM<sub>2.5</sub>.particles across the width of a human hair.



### KS1/KS2

- Factories
- Power stations
- Boilers heating houses, businesses, the school
- · Chemicals from cleaning products etc.
- Transport produces a lot of pollution:
  - o Cars, Taxis,
  - o Lorries, Buses
- Large vehicles like lorries and buses cause a lot of pollution.

### KS2

- Diesel vehicles are bad as they produce more Nitrogen Dioxide and Particulate matter'.
- Lorries, buses, and vans and taxis are often diesels.



### KS1/KS2

- Cough
- Breathing difficulties
- Asthma makes it harder for people with asthma to breath
- Makes us ill
- May need to see the doctor or go to hospital
- So it's a real problem we need to something about.

# Where do you think you are most exposed to poor air quality?





### KS1/KS2

- Can anyone tell me what this image is?
- It's our school point out features like the playground and main roads to get bearings.
- Based on what we've talked about, and what the causes of air pollution are, which place do you think is most polluted by show of?
  - A
  - о В
  - o C

#### **KS1/KS2**

- Explain the bar along the top shows that areas in blue or green are good, areas in yellows/orange/red/purple are more polluted
- Well done to everyone who got it right
- Explain it's because all the traffic on the main roads is a major source of the pollution

#### **KS1/KS2**

- We've seen what a big part transport plays in air pollution, so let's think about how we travel to school
- Show of hands
- Which is best in terms of air pollution?
- · Why?



### KS1/KS2

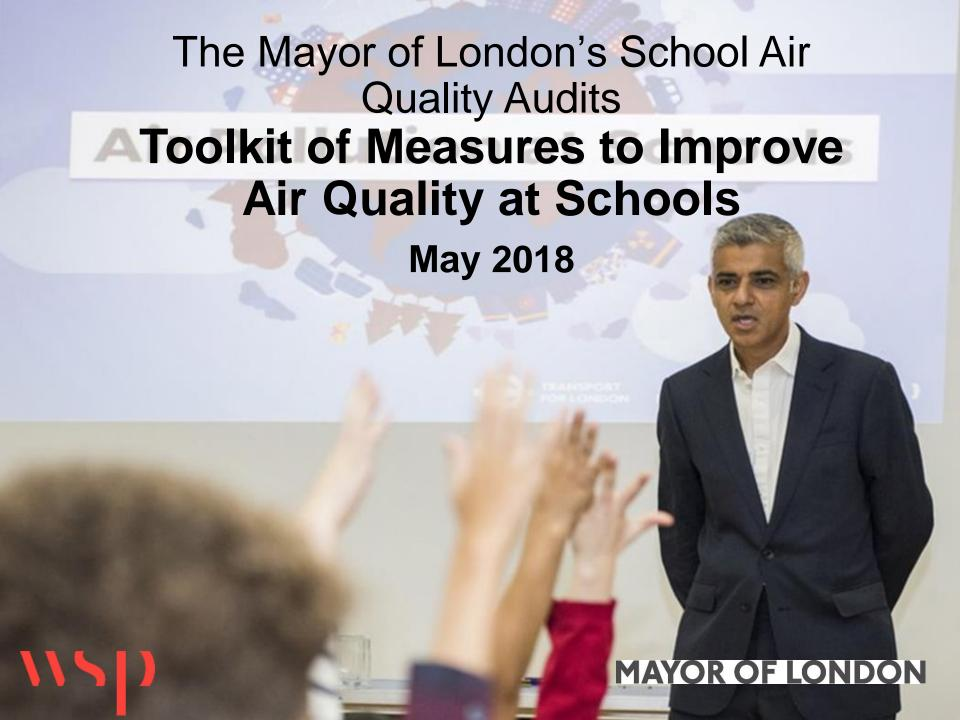
- Key in the ignition = stopping engine idling (where people leave the engine running when parked).
- More travel by walking, scooting, cycling ....or public transport
- Though we know some people may need to travel by car
- Electric cars
- Planting trees to capture and absorb some pollution (particulates)



### KS1/ KS2

- Themselves
- Class mates
- Teachers
- Family
- · Wider community
- The Council
- The Mayor
- Transport for London
- The Government
- · ....everyone has a part to play

# **Appendix D – Toolkit of Measures to Improve Air Quality at Schools**



# **Summary of Measures**

1. HI	GHWAY MEASURES
Α	Anti-idling
A1	Fines
A2	Campaigns, including driver engagement
	Information signage
В	Reducing traffic flow
B1	'School Streets'
B2	Collapsible bollards
В3	'Play Streets' (temporary measure)
	Road closure
	Filtered permeability
В6	One-way streets/ No entry restrictions
	ULEV-only streets
В8	Width restriction (e.g. 7ft)
В9	Environmental weight limit signs
	Reallocate roadspace
B11	Weight restrictions
С	Smoothing traffic flow/speed
C1	Modify traffic calming
C2	Optimise traffic signals
C3	Junction improvements
D	Reducing drop-off activity
D1	Public Space Protection Orders
	School Keep Clear markings
D3	Double/single yellow lines
D4	Improve enforcement of restrictions
E	Improved pedestrian and cyclist
_	environment
E1	Improved pedestrian environment - footway
'	widening, kerb build-outs
E2	Improved crossing facilities on desire lines
	Traffic calming
E4	Improve Visibility of the School
E5	Cycle hangers
F	Promote a switch to low emission vehicles
-4	Ultra-low Emission Zone (ULEZ) & Low
F1	Emission Zone (LEZ)
F2	Comprehensive charging provision for ULEVs

C	Parking/loading
G	Parking/loading
G1	Identify a Park & Stride site
G2	Remove or relocate parking/ loading bays
	and/or amend restrictions
G3	Introduce kerb blip loading restrictions
G4	Enforce parking restrictions
G5	Additional parking charges for more polluting
G6	vehicles
G6	Introduce or amend CPZ restrictions around
00	school to restrict non-residents parking
G7	Parking rationalisations with ULEV car clubs
Н	Buses
H1	Bus stop relocation
H2	Low emission buses
ı	Freight and Deliveries
11	Engage with local businesses to reduce
П	freight/ delivery emissions
	Promote low emission vehicles for freight and
12	deliveries
	Delivery Servicing Plans (DSPs) for new
13	developments
14	Re-time Borough commercial waste collection
J	Construction
	Planning conditions to reduce impacts of
J1	freight traffic
	Managing the impact of dust and emissions
J2	
	Iduring construction and demolition
	during construction and demolition
.13	Retrospective discussions with already
J3	Retrospective discussions with already
	Retrospective discussions with already permitted developments to lessen the impacts
J4	Retrospective discussions with already permitted developments to lessen the impacts Non-Road Mobile Machinery Audit
	Retrospective discussions with already permitted developments to lessen the impacts Non-Road Mobile Machinery Audit Planning Policy and Strategy
J4 <b>K</b>	Retrospective discussions with already permitted developments to lessen the impacts Non-Road Mobile Machinery Audit  Planning Policy and Strategy Healthy Streets approach, sustainable
J4	Retrospective discussions with already permitted developments to lessen the impacts Non-Road Mobile Machinery Audit Planning Policy and Strategy Healthy Streets approach, sustainable transport and roadspace reallocation from
J4 K K1	Retrospective discussions with already permitted developments to lessen the impacts Non-Road Mobile Machinery Audit  Planning Policy and Strategy Healthy Streets approach, sustainable transport and roadspace reallocation from vehicular traffic
J4 K K1	Retrospective discussions with already permitted developments to lessen the impacts Non-Road Mobile Machinery Audit  Planning Policy and Strategy  Healthy Streets approach, sustainable transport and roadspace reallocation from vehicular traffic  Green Infrastructure
J4 K K1 L	Retrospective discussions with already permitted developments to lessen the impacts Non-Road Mobile Machinery Audit Planning Policy and Strategy Healthy Streets approach, sustainable transport and roadspace reallocation from vehicular traffic Green Infrastructure Green screens
J4 K K1 L L L L L L L L L L L L L L L L L	Retrospective discussions with already permitted developments to lessen the impacts Non-Road Mobile Machinery Audit Planning Policy and Strategy Healthy Streets approach, sustainable transport and roadspace reallocation from vehicular traffic Green Infrastructure Green screens Trees, shrubs, planters
J4 K K1 L	Retrospective discussions with already permitted developments to lessen the impacts Non-Road Mobile Machinery Audit Planning Policy and Strategy Healthy Streets approach, sustainable transport and roadspace reallocation from vehicular traffic Green Infrastructure Green screens

L4 Pocket parks

2. S	CHOOL SITE MEASURES
	School Grounds
M1	Additional scooter/ cycle parking
	Staff car parking
	Anti-idling for deliveries
M4	Re-timing for deliveries
IVI4	Reduce number of deliveries, staff/visitor
M5	
IVIO	vehicle trips and/or use more sustainable modes
M6	
_	Relocate pedestrian entrances
	Green screens
M8	Trees/ shrubs/ planters
M9	Green spaces
M10	Pupil & staff cycle parking
M11	Reduced waiting times to enter school grounds
M12	Relocate playgrounds and free flow spaces
M13	Co-ordinate start/ finish times with nearby
IVIIO	schools
M14	Reconsider playground layouts to reduce
IVI I →	exposure
M15	Sheltered waiting areas for parents/ guardians
Sch	ool Building
N	School boilers/ heating
N1	Upgrade aging boilers
N2	Install Optimising Compensator Control
IN∠	System for School Boilers
N3	Boiler flues and extraction equipment
N4	Reducing over-heating and tackling heat gain
N5	Replace aging radiators
0	Improve product choice (e.g. cleaning
U	products)
01	Improve product choice (e.g. cleaning
Oi	products)
Р	Regular service & maintenance of
P	appliances and equipment
P1	Regular service & maintenance of appliances
PI	and equipment
Q	Improve school building insulation
Q1	Improve school building insulation
Q2	Upgrade windows
-00	Replace temporary classrooms with
Q3	permanent structures
Q4	Green Roofs
S	Ventilation / Air Filtration
S1	Installation of Air Conditioning Units
S2	Introduce Air Filtration Systems
S3	Install HEPA Filters in Air Handling Units
S4	Other air filtration systems - air purifiers
S	Other
S1	Air quality monitoring and information provision

eco-monitors and walking route maps.

J. DI	ENAVIOURAL IVIEASURES
T1	Attain improved STARS accreditation status,
	ultimately Gold status.
	Promote cleaner walking routes to school
	Promoting Park & Stride
T4	Promoting car sharing
	Walking Route Maps / Leaflets
T6	Parent and Public Workshops
T7	Prepare 'Welcome Packs' for new pupils / parents
T8	Deliver Air Quality focused lesson/s to children
T9	Awareness raising session amongst staff
T10	Daily monitoring of London Air website/ app
T11	Add Air Quality to Junior Citizenship Scheme
T12	Anti-idling campaign
T13	Attain an improved Award in Healthy Schools
113	London, ultimately a Gold Award
T14	Awareness raising events amongst the wider community
T15	Cycle training and promotional initiatives
	Gamification to promote active travel
	Restrict or reduce personal deliveries
T18	CPD supporting teachers subject knowledge
110	on air quality
T19	Walking Buses
4. W	IDER MEASURES
	Targeted scrappage scheme for polluting

3. BEHAVIOURAL MEASURES

# WIDER MEASURES Targeted scrappage scheme for polluting vehicles entering London Reform Vehicle Excise Duty Promote a transition to electric heating and heat pumps Reform Buildings Regulations to promote heat pumps Jero emission zones

# **Highway Measures**

Air c	quality audit approach: Purpose Assessment Criteria						Wider Benefits											Suitability			
A.) Air quality assessments and context plan				ıt													S				
prepa	aration			her					ort					ηt			ive				
B.) Fieldwork – complete audit templates with input				/en					dsι					mei	S		ect				
from	the school and borough officers (air quality,	S	ē.	oro.			ort		trar		/			ıuo.	ost	g	objectives			<u>ia</u>	
scho	ol travel, transport planning). Use Toolkit as	Ç	ınsı	mp		<u>£</u>	ddr	>-	ole	ity	/ac	ion	>	nvir	g G	sin		S	SS	a trial	
refer	ence.	Пo	(po	ty I	+	liq	Ĭ.	safety	nak	neu	priv	uct	rsit	g e	atir	rai	H	ad	Roads	ō	
C.) F	Review findings and identify key issues, sources	Reduce Sources	Reduce Exposure	Potential Air Quality Improvement	Cost	Deliverability	Stakeholder Support	o Si	Promotion of sustainable transport	Visual amenity	Security, privacy	Noise reduction	Biodiversity	Improved learning environment	Reduced operating costs	Awareness raising	Support STARS and HSL	Main roads	r R	Suitability for	
of en	nissions and causes of exposure	on	nce	Ø	0	eliv	덛	Road	sns	sua	curi	se	Sioc	əarı	d o	en.	<b>3</b> S	/aii	Minor	pilli	
D.) lo	dentify measures from the Toolkit to address	Şeq	edı	Air		Δ	¥e	22	ο r	Vis	Sec	Noi	ш	od le	aor	wai	TAI	2	Σ	nita	
these	e issues, informed by the audit findings	"	~	ial			Sts		tior					ove	edı	Ą	rt S			Š	
E.) lo	dentify funding sources and task owners			ent					mo					npr	R		odo				
	stablish an approach to monitoring the			Pot					Pro					ı			Sup				
effec	tiveness of measures																•,				
1. HI	GHWAY MEASURES (Key Stakeholder: Boro	ugh/	TfL)																		
Α	Anti-idling																				
A1	Fines	Χ		L	L	L	Η										Χ	Υ	Υ	Υ	
A2	Campaigns, including driver engagement	Χ		L	L	L	Ι										Χ	Υ	Υ	Υ	
А3	Information signage	Χ		L	L	L	Н										Χ	Υ	Υ	Υ	
В	Reducing traffic flow																				
B1	'School Streets'	Χ		L	М	М	М	Χ											Υ	Υ	
B2	Collapsible bollards	Χ		L	L	М	М	Χ											Υ	Υ	
В3	'Play Streets' (temporary measure)	Χ		L	L	S	Н	Χ	Χ							Χ			Υ	Υ	
B4	Road closure	Х	Χ	Н	L-M	S-M	L-M												Υ	Υ	
B5	Filtered permeability	Χ		М	М	М	L	Χ	Χ										Υ	Υ	
В6	One-way streets/ No entry restrictions	Х		М	L-H	S-M	М	Χ	Χ										Υ	Υ	
В7	ULEV-only streets	Х		М	М	М	L		Χ										Υ	Υ	
В8	Width restriction (e.g. 7ft)	Χ		L	L	S	М												Υ		
В9	Environmental weight limit signs	Χ		L	L	S	М												Υ		
B10	Reallocate roadspace	Х		М	Н	L	М		Χ									Υ	Υ		
B11	Weight restrictions	Χ		М	L	М	М	Χ											Υ		
С	Smoothing traffic flow/speed																				
	Modify traffic calming	Χ		L	М	S	Н											Υ	Υ		
C2	Optimise traffic signals	Χ		L	L-M	S-M	М											Υ	Υ	Υ	
C3	Junction improvements	Х		L	М-Н	M-L	L											Υ	Υ		
	Reducing drop-off activity																				
	Public Space Protection Orders	Χ		L	М	М	М	Χ										Υ	Υ		
D2	School Keep Clear markings	Х		L	L	S	М-Н	Χ										Υ	Υ		
	Double/single yellow lines	Χ		L	L	S	М	Χ										Υ	Υ		
D4	Improve enforcement of restrictions	Х		L	L	S-M	М	Χ										Υ	Υ		

## **Highway Measures**

1. HI	IGHWAY MEASURES (Key Stakeholder: Boro	ugh/	TfL)													
Е	Improved pedestrian and cyclist environment															
E1	Improved pedestrian environment - footway widening, kerb build-outs	Χ	Х	L	L-M	S-M	Н	Х	Х					Υ	Υ	Υ
E2	Improved crossing facilities on desire lines		Χ	L	L-M	S-M	Н	Χ	Χ					Υ	Υ	Υ
E3	Traffic calming	Χ		L	L-M	S-M	Н	Χ	Χ					Υ	Υ	Υ
E4	Improve Visibility of the School	Χ		L	L	S	Н	Χ						Υ	Υ	
E5	Cycle hangers	Χ		L	L-M	S	М		Χ				Χ	Υ	Υ	
F	Promote a switch to low emission vehicles															
F1	Ultra-low Emission Zone (ULEZ) & Low Emission Zone (LEZ)	Χ	Х	Н	Н	М	М		X					Υ	Υ	
F2	Comprehensive charging provision for ULEVs	Х		L	М	М	М		Х					Υ	Υ	Υ
G	Parking/loading															
G1	Identify a Park & Stride site	Χ		L	L	М	М									Υ
G2	Remove or relocate parking/ loading bays and/or amend restrictions	Χ		М	L	S-M	М							Υ	Υ	
G3	Introduce kerb blip loading restrictions	Χ		Г	Г	S	M							Υ	Υ	
G4	Enforce parking restrictions	Χ		L	L	S	М	Χ						Υ	Υ	
G5	Additional parking charges for more polluting vehicles	Χ		М	М	М	L							Υ	Υ	
G6	Introduce or amend CPZ restrictions around school to restrict non-residents parking	Χ		М	М	М	٦	Х						Υ	Υ	
G7	Parking rationalisations with ULEV car clubs	Χ		L	М	L	L		Χ					Υ	Υ	
Н	Buses															
H1	Bus stop relocation	Χ		М	М	М	L							Υ		
H2	Low emission buses	Χ		Н	Н	М	М							Υ		



## **Highway Measures**

1. H	GHWAY MEASURES (Key Stakeholder: Boro	TfL)																
ı	Freight and Deliveries																	
11	Engage with local businesses to reduce freight/ delivery emissions	Х		М	L	М	L	X								Υ		
12	Promote low emission vehicles for freight and deliveries	Х		М	L	М	Г		Χ							Υ		
13	Delivery Servicing Plans (DSPs) for new developments	Х		L	L	М	L									Υ	Υ	
14	Re-time Borough commercial waste collection	Х		L	М	М	М									Υ	Υ	
J	Construction																	
J1	Planning conditions to reduce impacts of freight traffic	Х		М	L	М	L		Х							Υ		
J2	Managing the impact of dust and emissions during construction and demolition	Х	Х	L	L	S	М								X	Υ		
J3	Retrospective discussions with already permitted developments to lessen the impacts	Х		М	L	L	L		X							Υ		
J4	Non-Road Mobile Machinery Audit	Χ		L	L	S	М					Χ						
K	Planning Policy and Strategy																	
K1	Healthy Streets approach, sustainable transport and roadspace reallocation from vehicular traffic	X	Х	Н	Н	L	L		X							Υ	Υ	
L	Green Infrastructure																	
L1	Green screens		Х	L	L	S	Н			Χ	Χ					Υ	Υ	
L2	Trees, shrubs, planters		Χ	L	L	S-M	М			Χ						Υ	Υ	
L3	Green Gateways		Х	L	L	S	Н			Χ						Υ	Υ	
L4	Pocket parks		Χ	L	М	S-M	Н									Υ	Υ	



## **School Site Measures: school grounds**

2. S	CHOOL SITE MEASURES (Key Stakeholder: \$	ol/ B	oroug	gh)														
M	School Grounds																	
M1	Additional scooter/ cycle parking	Χ		L	L	S	Н		Χ							Χ		
M2	Staff car parking	Χ		L	L	М	L		Χ									
М3	Anti-idling for deliveries	Χ		L	L	S	Н											
M4	Re-timing for deliveries	Χ		L	L	S	М	Χ										
	Reduce number of deliveries, staff/visitor																	
M5	vehicle trips and/or use more sustainable	Χ		L	L	M	M		Х									
	modes																	
M6	Relocate pedestrian entrances		Χ	L	L	S	М											
M7	Green screens		Χ	L	М	М	М			Χ	Χ		Χ					
M8	Trees/ shrubs/ planters			L	L-M	М	Н						Χ		Χ			
M9	Green spaces		Χ	L	L	S	Н											
M10	Pupil & staff cycle parking	Χ		L	L	S	Н		Χ							X		
M11	Reduced waiting times to enter school grounds		Х	L	L	S	Н		Х									Υ
M12	Relocate playgrounds and free flow spaces		Χ	М	М-Н	М	M				Χ	Χ						
M13	Co-ordinate start/ finish times with nearby schools	Х	Х	L	L	S	L	Х										
M14	Reconsider playground layouts to reduce exposure		Х	L	L	S	М											
M15	Sheltered waiting areas for parents/ guardians	X	Х	L	L	S	М		Х									



## **School Site Measures: school building**

2. S	CHOOL SITE MEASURES (Key Stakeholder: \$	Scho	ol/ B	oroug	gh)											
Sch	ool Building															
N	School boilers/ heating															
N1	Upgrade aging boilers	Х		L	L-H	S-M	М-Н						Χ			
N2	Install Optimising Compensator Control System for School Boilers	Х		L	L	S	Н						Х			
N3	Boiler flues and extraction equipment		Х	L	L	S	М									
N4	Reducing over-heating and tackling heat gain	Χ		L	L-M	S	Н					Χ	Х			
N5	Replace aging radiators	Χ		L	М	S-M	М					Χ	Χ			
0	Improve product choice (e.g. cleaning products)															
01	Improve product choice (e.g. cleaning products)	Х	Х	L	L	S	Н									
Р	Regular service & maintenance of appliances and equipment															
P1	Regular service & maintenance of appliances and equipment	Х		L	L	Ø	Н									
Q	Improve school building insulation															
Q1	Improve school building insulation	Χ		L	L-M	S-M	М-Н			Χ		Χ	Χ			
Q2	Upgrade windows		Χ	L	L-H	S-M	М-Н			Χ		Χ	Χ			
Q3	Replace temporary classrooms with permanent structures	Х		L	Н	M-L	М					Χ	Х			
Q4	Green Roofs		Χ	L	М	М	М		Χ		Χ					
S	Ventilation / Air Filtration															
S1	Installation of Air Conditioning Units		Χ	L	L-H	S-M	М-Н					Χ				Ш
S2	Introduce Air Filtration Systems		Χ	L	М	M	M					Χ				Ш
S3	Install HEPA Filters in Air Handling Units		Χ	L	L	S-M	М					Χ				
S4	Other air filtration systems - air purifiers		Χ	L	L-M	S-M	М					Χ				
S	Other															
S1	Air quality monitoring and information provision eco-monitors and walking route maps.	Х	Х	L	L	S	Н							Χ		



### **Behavioural Measures**

3. BI	EHAVIOURAL MEASURES (Key Stakeholder:															
T1	Attain improved STARS accreditation status, ultimately Gold status.	Х		L	L	S-M	Ι						Х			
T2	Promote cleaner walking routes to school	Χ	Χ	L	L	S	Н		Χ				Χ	Χ		
Т3	Promoting Park & Stride	Χ		L	L	S-M	Н		Χ				Χ	Χ		
T4	Promoting car sharing	Χ		L	L	S	Н		Χ					Χ		
T5	Walking Route Maps / Leaflets		Χ	L	L	S	Н		Χ				X	X		
T6	Parent and Public Workshops	Χ	Χ	L	L	S	Н						X	X		Υ
T7	Prepare 'Welcome Packs' for new pupils / parents	Χ	Х	L	L	S	Н	Χ	Х				X	X		Υ
Т8	Deliver Air Quality focused lesson/s to children	Χ	Х	L	L	S	Η						X	X		Υ
T9	Awareness raising session amongst staff	Χ	Χ	L	L	S	Н						X			
T10	Daily monitoring of London Air website/ app	Χ	Χ	L	L	S	Η					Χ	X			
T11	Add Air Quality to Junior Citizenship Scheme	Χ	Χ	اــ	Ш	S	Η						X			
T12	Anti-idling campaign	Χ		L	L	S	Н						X	X		
T13	Attain an improved Award in Healthy Schools London, ultimately a Gold Award	Χ	Х	L	L	S-M	Ι						X	X		
T14	Awareness raising events amongst the wider community	Χ	Χ	L	L	S-M	М						X			
T15	Cycle training and promotional initiatives	Χ		L	L	S	М	Χ	Х					Χ		
T16	Gamification to promote active travel	Χ		L	L-M	M	М		Χ					X		
T17	Restrict or reduce personal deliveries	Χ		Ш	L	S	М									
T18	CPD supporting teachers subject knowledge on air quality	Χ	X	Ш	٦	S-M	М						X	X		
T19	Walking Buses	Χ		L	L	S	М		Χ				X	Χ		

### **Wider Measures**

4. W	IDER MEASURES (Key Stakeholder: Borougl	t)												
V1	Targeted scrappage scheme for polluting vehicles entering London	Χ		Ι	Η	L	L							
V2	Reform Vehicle Excise Duty	Χ		Н	М	L	L							
I V.3	Promote a transition to electric heating and heat pumps	Χ		Н	М	Г	L							
V <del>4</del>	Reform Buildings Regulations to promote heat pumps	Х		М	М	L	L							
V5	Zero emission zones	Χ	Χ	Н	Н	L	L							

### Other formats and languages

For a large print, Braille, disc, sign language video or audio-tape version of this document, please contact us at the address below:

Greater London Authority City Hall The Queen's Walk More London London SE1 2AA

Telephone **020 7983 4000 www.london.gov.uk** 

You will need to supply your name, your postal address and state the format and title of the publication you require.

If you would like a summary of this document in your language, please phone the number or contact us at the address above.